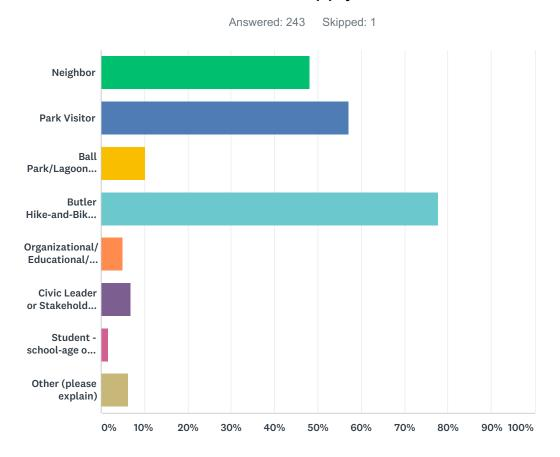
Q1 What best describes your activity related to Holly Point? Please check all that apply.

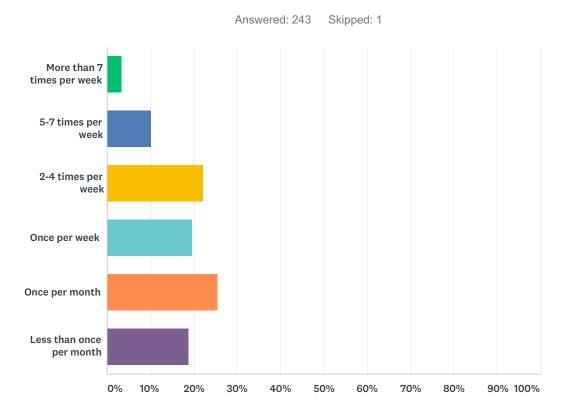


ANSWER CHOICES	RESPONSES	
Neighbor	48.15%	117
Park Visitor	57.20%	139
Ball Park/Lagoon Recreational User	10.29%	25
Butler Hike-and-Bike Trail User	77.78%	189
Organizational/Educational/Recreational Program Coordinator	4.94%	12
Civic Leader or Stakeholder - Board Member/staff/committee appointee	7.00%	17
Student - school-age or programming	1.65%	4
Other (please explain)	6.17%	15
Total Respondents: 243		

#	OTHER (PLEASE EXPLAIN)	DATE
1	Na	7/5/2019 4:49 PM
2	Need dog running parks, fenced in, as many as possible.	7/5/2019 1:21 PM
3	Transportation Planner	7/5/2019 12:38 PM
4	Employee in the neighborhood	7/5/2019 7:43 AM

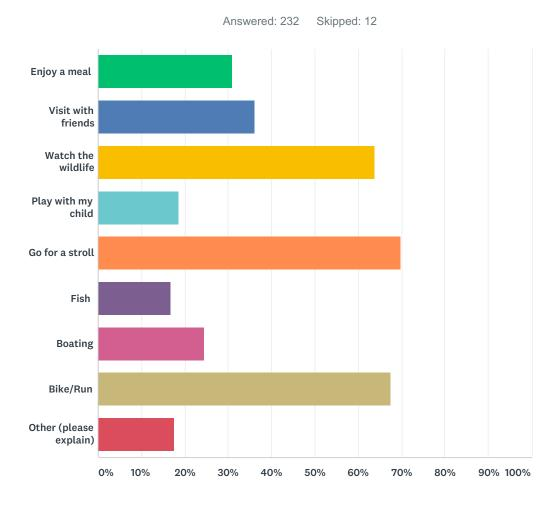
I run by there every day	7/3/2019 4:26 PM
AURA member	7/1/2019 10:10 AM
too far away for me	6/17/2019 9:21 AM
austin resident sine 1983	6/12/2019 11:23 AM
Dog walker	6/10/2019 11:16 AM
I think it would be a great place for a dog park. We need areas where dogs can be off leash, away from the main trail. People can walk there and reduce traffic by not having to drive to a dog park.	6/10/2019 7:03 AM
walk dog 4+ miles per day on trail	6/8/2019 10:02 AM
Fisherman	6/8/2019 9:27 AM
Paddleboard enthusiast that often launches from Fiesta Beach	6/7/2019 2:57 PM
Running program out of Camacho Activity Center	5/29/2019 3:57 PM
Involved in Festival Beach Community Garden and the Festival Beach Food Forest which are very close to the Butler Trail near the RBJ building. I have participated in the HollyShores master planning process for several years.	5/26/2019 3:32 AM
	AURA member too far away for me austin resident sine 1983 Dog walker I think it would be a great place for a dog park. We need areas where dogs can be off leash, away from the main trail. People can walk there and reduce traffic by not having to drive to a dog park. walk dog 4+ miles per day on trail Fisherman Paddleboard enthusiast that often launches from Fiesta Beach Running program out of Camacho Activity Center Involved in Festival Beach Community Garden and the Festival Beach Food Forest which are very close to the Butler Trail near the RBJ building. I have participated in the HollyShores master

Q2 How often do you visit or otherwise use Holly Point?



ANSWER CHOICES	RESPONSES	
More than 7 times per week	3.29%	8
5-7 times per week	10.29%	25
2-4 times per week	22.22%	54
Once per week	19.75%	48
Once per month	25.51%	62
Less than once per month	18.93%	46
TOTAL		243

Q3 Uses - What would you like to do more of at Holly Point? Select one or more as appropriate.



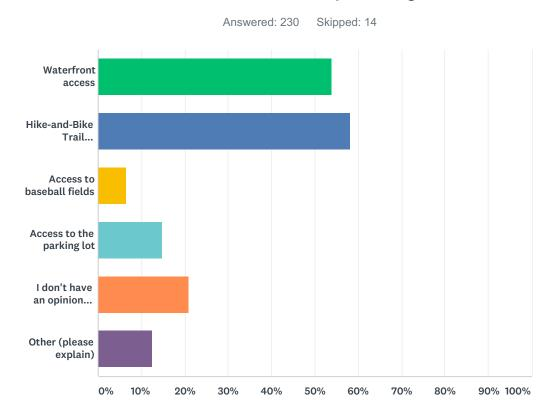
ANSWER CHOICES	RESPONSES	
Enjoy a meal	31.03%	72
Visit with friends	36.21%	84
Watch the wildlife	63.79%	148
Play with my child	18.53%	43
Go for a stroll	69.83%	162
Fish	16.81%	39
Boating	24.57%	57
Bike/Run	67.67%	157
Other (please explain)	17.67%	41
Total Respondents: 232		

#	OTHER (PLEASE EXPLAIN)	DATE
1	M	7/11/2019 7:56 AM

2	Yoga, meditation and attend eco events	7/8/2019 11:42 PM
3	Connect the trail where it dead-ends just behind the baseball fields.	7/5/2019 1:59 PM
4	Host activities like concerts, festivals, etc.	7/5/2019 1:51 PM
5	Play with my dogs. Tons of dogs nearby. Fenced in dog parks help dogs run, when dog owners cannot run. There are an abundance of dogs throughout the neighborhood.	7/5/2019 1:25 PM
6	I'm in a power wheelchair, smooth trails are a must.	7/5/2019 1:11 PM
7	Internet access	7/5/2019 12:48 PM
8	Dog Park with water access	7/4/2019 7:03 PM
9	Play with my dogs	7/4/2019 5:32 PM
10	В	7/4/2019 7:00 AM
11	I love more option for lives music and screens on the green.	7/3/2019 5:55 PM
12	Run / swim the dog	7/2/2019 5:26 PM
13	Swim or splash pad for all ages and abilities	6/26/2019 2:16 PM
14	I would like easier access to kayaking. Like a place to keep my kayak since I live within walking distance but have no place to keep a kayak. Easier access for water sports.	6/24/2019 6:53 PM
15	I am so frustrated that I regularly ride by a beautiful lagoon surrounded by chain link fence keeping me from enjoying it. And ironically, there is a "private property" sign on it. Since when is our park and lake private property!	6/22/2019 2:30 PM
16	More trail along the water's edge.	6/19/2019 7:37 PM
17	NO bikes should have access to Holly Point; they need to stick to the existing hike/bike trail	6/13/2019 3:56 PM
18	off leash dog park	6/13/2019 10:36 AM
19	I enjoyed the peacefulness that there was prior to the recent development. I understand and respect the new development but hopefully, it can remain a peaceful place for everyone.	6/11/2019 10:00 AM
20	Off leash dig park with water access.	6/10/2019 11:18 AM
21	While your efforts for input are admirable, please try to get more neighbors' opinions as well. Provide surveys to parents of Camacho Rec. Center programs.	6/10/2019 10:57 AM
22	Hiking	6/10/2019 10:54 AM
23	Play with my dog in the water.	6/10/2019 10:44 AM
24	#1 is SWIM! #2, let my dog off leash in wild areas off the trail proper. NO motor boats please: only SUP and Kayaks.	6/8/2019 3:22 PM
25	Play with my dog	6/8/2019 11:19 AM
26	I am not a frequent visitor of the park, but I am a regular trail user. In my opinion, this point presents an unusual opportunity (along the trail) to be on the lake in a "to" place instead of a "through" place. I would encourage TTF to celebrate this through design intended to be a destination for families.	6/8/2019 11:12 AM
27	Hang out with family and friends.	6/8/2019 11:06 AM
28	I would like more handicap access to the park so that senior citizens can use it more.	6/8/2019 10:53 AM
29	dog walking, swimming, cooling off in hot Austin summer & playing ball with other dogs	6/8/2019 10:07 AM
30	Public kayak storage is something I would love to see on the lake. I can rent them but I can't store my own.	6/7/2019 5:38 PM
31	Specifically paddle boarding, and I bring my own equipment	6/7/2019 3:18 PM
32	see artwork/sculpture, learn more about the history of the site	6/7/2019 9:32 AM
33	Yoga	6/6/2019 11:24 PM
34	Play with my dog.	6/6/2019 10:56 PM
35	Play ball with dogs.	6/6/2019 5:00 PM

36	Enjoy a natural area that is wildlife friendly to contemplate nature (without hardscape)	5/29/2019 4:14 PM
37	Launch kayaks	5/29/2019 4:01 PM
38	Biking +	5/29/2019 3:58 PM
39	Kayak	5/26/2019 3:35 AM
40	Walk the dog/ walk with neighbors and their dogs	5/22/2019 3:12 PM
41	Be able to use the boat dock that is handicap accessible.	5/22/2019 9:21 AM

Q4 Uses - This project will work to make Holly Point and the trail more accessible and compliant with the American Disabilities Act (ADA) guidelines. Are there specific concerns or areas that you feel should be considered in this planning?

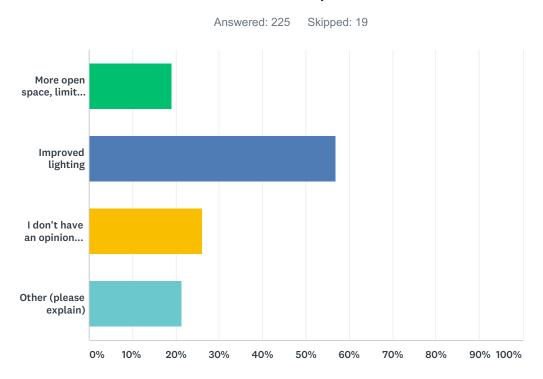


ANSWER CHOICES	RESPONSES	
Waterfront access	53.91%	124
Hike-and-Bike Trail realignment	58.26%	134
Access to baseball fields	6.52%	15
Access to the parking lot	14.78%	34
I don't have an opinion about this.	20.87%	48
Other (please explain)	12.61%	29
Total Respondents: 230		

#	OTHER (PLEASE EXPLAIN)	DATE
1	We need closer transit and bike access, smaller parking lots if any and those need to be permeable pavement to filter toxic motor oil and fluids. Electric car quickcharging is needed like at Seaholm, it takes just 20 minutes. Oracle should contribute as they will benefit from wealthy neighbors. Affordable housing also needs to be required on neighboring lots as fancy improvements too often wreck affordability.	7/8/2019 11:42 PM
2	Accessible wheelchair friendly trail, ie no bricks.	7/5/2019 2:13 PM
3	Please do not pave over the park with parking. Please.	7/5/2019 1:12 PM
4	Natural erosion often dictates my trips	7/5/2019 1:11 PM

5	Keeping it as simple as possible, leave the least evidence of the human touch.	7/5/2019 1:04 PM
6	Scooters and eBikes should be able to use it too!	7/4/2019 10:44 AM
7	Improve boat ramp	7/3/2019 8:02 PM
8	Planning should include ways to protect it from overuse, errosion, runoff, loitering abuse	7/2/2019 3:21 PM
9	Fishing pier	6/26/2019 2:16 PM
10	Please no parking. More parkland. Would love for this land to be incorporated into the trail! Also would love for there to be water access!	6/19/2019 3:08 PM
11	Great to hear! The ADA slopes should be built to accommodate those who need ADA compliant accommodations as well as others walking/running on foot or going by bike. Avoid placing railings that serve as obstacles that cause injuries; avoid installing "rollercoaster" ramps that have rapidly and frequently changing slopes (such the one connecting YMCA East to Walnut Creek Trail) that can contribute to crashes; include stairs in addition to ramps if the only viable ramp routes are circuitous.	6/16/2019 6:03 PM
12	should be green space onlystrictly pedestrian traffic only; with limited trails	6/13/2019 3:56 PM
13	Preserving the natural landscape and wildlife.	6/12/2019 7:18 PM
14	I think Holly should be protected from bikes. Perhaps there should be signs that ask cyclist to dismount when engaging with the holly point park	6/11/2019 10:00 AM
15	I strongly support more opened access/trails in this area. I suggest directing targeted access via hand-scraped trails to limit foot traffic and damage to natural areas of the trail.	6/10/2019 10:44 AM
16	People with ADA issues often have increased needs for restrooms. Have mobility issues, this is often the case for me.	6/9/2019 3:46 PM
17	Mobility impaired folks should have access to the pond behind Fiesta Gardens: at a minimum.	6/8/2019 3:22 PM
18	preserving the old neighborhood	6/8/2019 11:06 AM
19	Yes please make the park more accessible to the handicapped. To me that is the number one priority.	6/8/2019 10:53 AM
20	Types of surface materials used, angle of incline towards park, accessible tables, gazebo or covered protected areas	6/8/2019 10:22 AM
21	off leash area for well behaved dogs with access to water for dog activities, cool off, get drink of waterwhat makes Austin a special place to live.	6/8/2019 10:07 AM
22	The bridge closest to the damn is scary and falling apart. I am scared of riding bike on the dam.	6/7/2019 5:38 PM
23	possible boat launch access?	6/7/2019 9:32 AM
24	Please keep it as natural as possible with just a simple trail to save the gorgeous trees and grass. Please don't let this little jewel become paved and crowded and pls don't install a boat landing.	6/7/2019 8:23 AM
25	Access to areas where you can play with your dog.	6/6/2019 10:56 PM
26	Leave it wild	6/6/2019 5:00 PM
27	Wheelchair access	5/29/2019 3:58 PM
28	Dog play area. Human and dog swim area	5/22/2019 3:12 PM
29	Have a boat dock.	5/22/2019 9:21 AM

Q5 Uses - Are there any improvements that could enhance security or otherwise make you feel more at ease regarding safety? Select one or more and explain.



ANSWER CHOICES	RESPONSES	
More open space, limit vegetation or landscaping	19.11%	43
Improved lighting	56.89%	128
I don't have an opinion about this.	26.22%	59
Other (please explain)	21.33%	48
Total Respondents: 225		

#	OTHER (PLEASE EXPLAIN)	DATE
1	More businesses along the trail to bring more users	7/9/2019 6:59 AM
2	More bike police and rangers, ambient lighting and 24 hour honorable person use, night fishing perhaps?	7/8/2019 11:42 PM
3	Keep as natural as possible.	7/5/2019 2:10 PM
4	Cut back vegetation where trails dead-ends. Lots of poison ivy , homeless people camp out in vegetation back there.	7/5/2019 1:59 PM
5	I like the natural looking benches, the round area with the tree, the fishing pier	7/5/2019 1:56 PM
6	Keep the plants. Light - Dark-sky compliant.	7/5/2019 1:44 PM
7	When hiking from Riverside bus stop after the bus #322 stops running, people have to walk or wheel from the Riverside at IH-35 bust stop to 21 Waller St. It is dark walking across the river but much darker when walking the ramp down to the north shore to wheel or walk to 21 Waller. Light up the ramp off the sidewalk bridge coming here.	7/5/2019 1:25 PM
8	Clean out homeless campsites and sleeping; eliminate drug use in the park (near RBJ)	7/5/2019 12:55 PM

9	avoid areas with clusters of think undergrowth where someone could hide in, especially in areas with less human traffic walking by.	7/5/2019 12:48 PM
10	Keep it natural, and maintained	7/4/2019 7:03 PM
11	Uses that attract more people so it becomes less desolate	7/4/2019 5:32 PM
12	More vegetation, limiting same is an inappropriate survey question for a park.	7/4/2019 12:38 PM
13	More signs to tell people how to behave (be more careful of your surroundings when you are running with noise cancelling headphones, don't use a long leach when walking your dog, etc.)	7/4/2019 10:44 AM
14	Safety station/police button	7/4/2019 7:00 AM
15	Increased police patrols & remove homeless camps	7/3/2019 8:02 PM
16	Include a workout area, or mini playground, picnic benches, or park benches to make it an area that draws more people. Safety in numbers is the idea.	7/3/2019 6:34 PM
17	Keep it natural	7/3/2019 6:02 PM
18	It would be great to have lights to use the trail after dark. Also, the boat ramp crossing the trail interferes with runners/bikers.	7/3/2019 4:28 PM
19	Check the bridge it bounces when a single runner goes on it. Fight the graffiti. It is everywhere between the dam to the east and the Festival Beach Boat Ramp.	7/1/2019 10:14 AM
20	I am there regularly (woman alone) and don't have significant safety concerns as far a scare people go. We once ran into a 5 foot plus rat snake sunning himself across the trail! keeping the vegetation cleared up would help visitors see people and snakes more clearly.	6/22/2019 2:30 PM
21	Want to make sure the space is safe for women.	6/19/2019 3:08 PM
22	should be left as rustic as possible	6/13/2019 3:56 PM
23	There aren't a lot of issues regarding crime or need for security in the area. The main issue is littering and destroying the land/wildlife.	6/12/2019 7:18 PM
24	take out buildings and make it more like rest of trail. do not put features in to make it a place to camp. do NOT put more walls for graffiti/art.	6/12/2019 11:26 AM
25	I feel that it's an extremely safe area.	6/11/2019 10:00 AM
26	Keep, but trim vegetation as appropriate. This should have natural feel and shading for hot, sunny days.	6/10/2019 12:46 PM
27	Keep areas as "wild" as possible.	6/10/2019 11:18 AM
28	I feel safe in this space now and often go at night with my dog and/or friends and family.	6/10/2019 10:44 AM
29	Native vegetation to attract wildlife. Should also be self renewing.	6/9/2019 3:46 PM
30	Please let us swim in the pond! Let us have access to Fiesta Gardens grounds. Please take down as many of those fences as possible. Also, if I can dream, a monkey bar for workouts.	6/8/2019 3:22 PM
31	More and improved lighting would be great so that folks can use the park in the evening.	6/8/2019 10:53 AM
32	Generally I feel very safe but frequently there is a guy that sleeps in women's bathroom behind Camacho Rec Center	6/8/2019 10:07 AM
33	Call box	6/8/2019 9:27 AM
34	Good policies on scooters and bikes so they don't overrun the space for walkers/runners.	6/7/2019 10:55 PM
35	We need a bridge to the south side. Pleasant Valley Bridge is dangerous for walkers and bikers.	6/7/2019 1:41 PM
36	keep it as natural as possible	6/7/2019 1:05 PM
37	See above. The Kreig field lights are enough light pollution already here, in addition to the adjacent ball fields. We don't want to run off all the birds and wildlife. It's like a sanctuary for them now. And for humans.	6/7/2019 8:23 AM
38	Please do not add lighting! This should remain as natural as possible. Artificial light all night every night is disruptive to wildlife (plant and animal). Remove poison ivythat is biggest safety concern I have.	6/7/2019 6:54 AM

39	While safety is important, invasive security measures should be avoided. The natural habitat, with respect to its own seclusion and rhythm, should be upheld as much as possible.	6/6/2019 11:37 PM
40	Locate a Downtown Rangers substation in the area, patrols on bikes, discourage homeless camping, emergency call boxes	6/6/2019 11:04 PM
41	Thank you for thinking of this. I think limiting vegetation is key and lighting at night/early morning is too. Thank you for planning ahead. Please take parking areas in to consideration for safety too.	6/6/2019 10:56 PM
42	Leave it wild	6/6/2019 5:00 PM
43	Security cameras in the parking lot. My truck was stolen from this location while I was out on a run.	5/31/2019 7:51 AM
44	If there is any added lighting it would be better to be low - there is enough natural light. No glaring overhead light is needed.	5/29/2019 4:14 PM
45	Please do not add lighting or more concrete. We enjoy nature.	5/29/2019 4:06 PM
46	Park Ranger presence	5/29/2019 3:38 PM
47	No security concerns personally	5/22/2019 4:40 PM
48	emergency call boxes	5/22/2019 3:12 PM

Q6 Are there any existing challenges/obstacles that prevent you from accessing the water?

Answered: 87 Skipped: 157

#	RESPONSES	DATE
1	The water needs to be tested, the city used pesticides in the 80's and there used to be warning not to eat fish from town lake. The bottom likely needs to be dredged for old cars and toxins that settle. There are currently too many parking lots and those can invite crime. I have seen sketchy cars and had to call 911 a few times.	7/8/2019 11:48 PM
2	no	7/8/2019 11:33 AM
3	no	7/6/2019 9:12 AM
4	No	7/5/2019 4:50 PM
5	Too much work.	7/5/2019 2:11 PM
6	Holly Point isn't well groomed - very little access to the water. Lots of overgrown weeds/shrubbery.	7/5/2019 2:00 PM
7	no	7/5/2019 1:51 PM
8	No	7/5/2019 1:44 PM
9	Tovo's and Lori's demands that Sheas pour metal drums of known toxins in the river to kill river rats. And spray roundup in sidewalk cracks and gardens on city sidewalks. Elfants will never budge supporting those who do that.	7/5/2019 1:26 PM
10	Ball fields	7/5/2019 1:13 PM
11	No. While cemented stones sidewalks are nice, they're not good for walkers, push wheelchairs, blind or folks who don't walk well.	7/5/2019 1:13 PM
12	No	7/5/2019 1:04 PM
13	No	7/5/2019 12:55 PM
14	No	7/5/2019 12:49 PM
15	the existing power substation	7/5/2019 12:42 PM
16	A better wider ped bridge, bicycles and people don't mix well on that bridge	7/5/2019 11:55 AM
17	Not really. There are steep slopes in several locations but I don't need to access the water everywhere!	7/4/2019 6:18 PM
18	access for dogs as along the auditorium shores dog park. Also clear separation between fishing areas (hooks) and dog areas.	7/4/2019 5:34 PM
19	No	7/4/2019 5:11 PM
20	No	7/4/2019 12:39 PM
21	overgrowth and lack of pathways	7/4/2019 11:56 AM
22	No	7/4/2019 10:04 AM
23	Having more trees/flowers that can provide shade.	7/3/2019 11:07 PM
24	None	7/3/2019 8:54 PM
25	Limited parking for boat trailer	7/3/2019 8:03 PM
26	None	7/3/2019 7:56 PM
27	1. Overgrowth of vegetation. 2. Desolate area and feels unsafe	7/3/2019 6:39 PM
28	No	7/3/2019 5:55 PM
29	No, I walk down there with my inflatable kayak	7/3/2019 4:31 PM

30	No	7/3/2019 3:45 PM
31	No trail to the water south of the fields	7/3/2019 3:20 PM
32	It's illegal to swim in the lake	7/3/2019 3:12 PM
33	No	7/2/2019 5:27 PM
34	No	7/2/2019 3:21 PM
35	Brush, trash lack of access to toilets	6/26/2019 2:19 PM
36	I don't access the water.	6/26/2019 1:31 PM
37	YES-the chain link fence around the lagoon and dock.	6/22/2019 2:31 PM
38	Would like a dock or boat launch.	6/19/2019 7:40 PM
39	I would love for there to be fewer parking lots and more parkland.	6/19/2019 3:10 PM
40	n/a	6/18/2019 12:24 PM
41	no	6/17/2019 9:23 AM
42	I mainly run	6/13/2019 3:09 PM
43	The water is not the cleanest as it is pretty far down the chain on the Colorado. Ensuring people who live along the northern part of the river or those who are visiting the are stop using heavy chemical detergents and sunscreen, littering, and putting things in the water that shouldn't be are the main obstacles in accessing the water.	6/12/2019 7:23 PM
44	festival beach has a space for kayaks that is basicallyCLOSED to the community in general only to select group open it up for everyone to launch	6/12/2019 11:29 AM
45	lack of signage right now it doesn't feel open and welcoming	6/11/2019 7:39 PM
46	No. I've used kayaks from the launch point hundreds of times.	6/11/2019 10:01 AM
47	No	6/10/2019 11:18 AM
48	Traffic	6/10/2019 10:58 AM
49	The bank is very steep along the bank, making water access difficult and even hazardous (could accidentally slide in).	6/10/2019 10:46 AM
50	There needs to be better trails behind the baseball fields. I enjoy the "natural/wild" setting and do not want further activities designed for the site, just improve access and clean up the shoreline. Additionally, there needs to be communication with the rowing team events. I have walked along trail during rowing events and spectators trample down the "no mow" vegetation along shoreline for view of the races. Maybe there can be specific designated viewing areas.	6/10/2019 10:20 AM
51	For those who dont live in neighborhood, distance to parking. Stability of ground near water's edge for fishing. Also benches, if you are ADA it's hard to drag fishing chairs to the water's edge.	6/9/2019 3:50 PM
52	Yes- gates	6/8/2019 3:22 PM
53	No	6/8/2019 1:49 PM
54	Crowded not enough docks	6/8/2019 1:29 PM
55	More ramps would be nice!	6/8/2019 11:31 AM
56	No	6/8/2019 11:12 AM
57	na	6/8/2019 11:07 AM
58	Very few handicapped accessible areas.	6/8/2019 10:54 AM
59	Angle of incline, surfaces not appropiate for wheelchairs, paths are narrow and dominated by very fast bikes	6/8/2019 10:25 AM
60	n/a	6/8/2019 10:11 AM
61	we need an official off leash area for well behaved dogs that allows access to water for cooling off	6/8/2019 10:10 AM
	and getting a drink of water	

		0/2/00/10 10 20 20 20
63	No	6/7/2019 10:56 PM
64	topography	6/7/2019 2:27 PM
65	no specific place to go	6/7/2019 1:06 PM
66	this section of the trail doesn't have great access to the water - the power plant and ballfields put quite a bit of distance between the water edge and trail. would be nice to get the trail a bit closer to the water's edge in this location, while potentially providing an additional spot for boat entry?	6/7/2019 9:34 AM
67	Lack of a boat ramp or dock	6/7/2019 9:31 AM
68	There is access to the water now.	6/7/2019 8:24 AM
69	slope	6/7/2019 8:05 AM
70	poison ivy along the banks, uneven terrain	6/7/2019 6:55 AM
71	Rental facilities on the North shore of the lake.	6/6/2019 11:05 PM
72	No	6/6/2019 10:57 PM
73	Lack of viewpoints	6/6/2019 9:55 PM
74	No	6/6/2019 5:00 PM
75	Take out the existing fencing around the pavillion at Jesse Segovia and Chicon!	6/2/2019 12:19 PM
76	no	5/30/2019 4:28 PM
77	No	5/29/2019 4:26 PM
78	Rubble makes it hard to access the water and banks are too steep.	5/29/2019 4:23 PM
79	Steep banks	5/29/2019 4:17 PM
80	I don't have a kayak etc.	5/29/2019 4:09 PM
81	No	5/29/2019 4:06 PM
82	NA	5/29/2019 3:58 PM
83	I don't use the water, but others do.	5/25/2019 3:49 PM
84	poison ivy and damaged trail from water run-off	5/22/2019 9:52 PM
85	I've lived down the street my whole life and didn't realize you could access water there. We used to jump off the bridge as kids.	5/22/2019 5:58 PM
86	yes! Make it more accessible to wade into the water	5/22/2019 3:13 PM
87	There is a fence around the dock.	5/22/2019 9:21 AM

Q7 What improvement would like to see that could enhance/improve your access to the water?

Answered: 88 Skipped: 156

#	RESPONSES	DATE
1	Another ramp and parking for easy kayak access in and out of the lake	7/9/2019 7:00 AM
2	It would also be good to see more diverse and modern, flexible, smaller sports fields. Baseball is boring and blocks off a lot of the park except for limited weekend use despite all the water and energy use. Perhaps there could be no baseball field fencing as well to make a continuous park. The area behind the field had several large, toxic fuel tanks for the Holly Plant and the soils will have to be thoroughly cleaned.	7/8/2019 11:48 PM
3	dock close to the water level	7/8/2019 11:33 AM
4	no opinion	7/6/2019 9:12 AM
5	None	7/5/2019 4:50 PM
6	Provided a limited # trail access points - leave many trees, wild plants/vegetation when doing so. Just clean it up.	7/5/2019 2:00 PM
7	none	7/5/2019 1:51 PM
8	I don't have problems accessing water.	7/5/2019 1:44 PM
9	Water fountain - bathroom handcap.	7/5/2019 1:38 PM
10	Stone steps - similar to auditorium shores. Also: Shade	7/5/2019 1:13 PM
11	Ramps that are not too steep	7/5/2019 1:13 PM
12	Keep electric scooters off the trail!! the two wheel kind.	7/5/2019 12:49 PM
13	Floating dock outside of lagoon	7/5/2019 12:42 PM
14	Softer launch areas (more gentle slopes)	7/4/2019 7:03 PM
15	An additional docking pier.	7/4/2019 6:18 PM
16	None	7/4/2019 12:39 PM
17	obvious and cleared pathways	7/4/2019 11:56 AM
18	I would love to see this area tie in with the new pedestrian bridge to bypass longhorn dam.	7/4/2019 10:04 AM
19	More trail connections to water's edge. Better sightlines overlooking the lake (reducing invasive vegetation).	7/4/2019 5:46 AM
20	Beach	7/3/2019 10:34 PM
21	more kayak/canoe docks	7/3/2019 8:54 PM
22	Better boat ramp trailer parking	7/3/2019 8:03 PM
23	Cleared area with sand or pebbles added for a welcoming entrance.	7/3/2019 6:39 PM
24	It would be nice for the trail to connect without having to cross streets shared with cars.	7/3/2019 6:14 PM
25	Not applicable.	7/3/2019 5:55 PM
26	A way for cars to drop off boats without crossing the pedestrian path. Maybe have boats drop off in the inlet and pedestrians cross the existing bridge?	7/3/2019 4:31 PM
27	Boat docks and rowing docks. Maybe also fishing piers	7/3/2019 3:45 PM
28	A deck out on to town lake would be swell	7/3/2019 3:20 PM
29	Small sanctioned swimming areas	7/3/2019 3:12 PM

30	Better lighting at night.	7/3/2019 2:32 PM
31	I think it's a great green space. I like that it's undeveloped and is a spot on the east side of the trail that allows for easy access to the water for dogs.	7/2/2019 5:27 PM
32	None	7/2/2019 3:21 PM
33	Fishing pier and clear short paths to fish from shoreline	6/26/2019 2:19 PM
34	I don't access the water. I do think it'd be great if water access and trail access were separate. Sometimes you have to run around boats/trucks at other parts of the trail.	6/26/2019 1:31 PM
35	Swimming	6/23/2019 5:43 PM
36	let all of the people of Austin use the dock. It sits empty all the time. A kayak and electric boat rental concession would fabulous!	6/22/2019 2:31 PM
37	Access from the basevall field parking lot for paddle boards, kayaks, small craft.	6/19/2019 7:40 PM
38	Would love for there to be a look out point or a pedestrian overlook.	6/19/2019 3:10 PM
39	Easy to maneuver for lauching kayaks. Non slip surfaces and shallow ramps.	6/18/2019 12:24 PM
40	n/a	6/17/2019 9:23 AM
41	Less trash, litter, people. More natural preservation of the land and wildlife.	6/12/2019 7:23 PM
42	kayak storage and launch at festival beach as has been mentioned in some of planning	6/12/2019 11:29 AM
43	place for easily getting dogs in and out of the water safely	6/11/2019 7:39 PM
44	Perhaps more signs for those that are unfamiliar with the preferred launch areas.	6/11/2019 10:01 AM
45	Encourage commuting w/public transit	6/10/2019 10:58 AM
46	Put in a boat access which would also be used by dogs for water play. Want the size of the access to protect the natural adjacent areas. Good compromise for access and natural access protection.	6/10/2019 10:46 AM
47	Better trails	6/10/2019 10:20 AM
48	Seating by the shore. Better yet, a beach with a swimming area that is protected and where the shore has been cleaned of debris so that it's safe it walk/swim around.	6/8/2019 6:10 PM
49	Open the pond to the public	6/8/2019 3:22 PM
50	Boardwalks on the water and more docks	6/8/2019 1:29 PM
51	Additional access points for canoe/kayak	6/8/2019 12:02 PM
52	NA	6/8/2019 11:12 AM
53	na	6/8/2019 11:07 AM
54	More and better handicapped and senior accessible trails and walkways. More benches so senior can sit and relax.	6/8/2019 10:54 AM
55	smoother inclines, regulation of bike positions or speed, wider paths	6/8/2019 10:25 AM
56	fishing area	6/8/2019 10:11 AM
57	Please be an advocate for establishment of off leash area for well behaved dogs. It does not make sense to have to drive to Auditorium Shores or Red Bud Isle for off leash access to trail and water.	6/8/2019 10:10 AM
58	Too steep	6/8/2019 9:28 AM
59	Ensure that there are good access points for those with disabilities	6/7/2019 10:56 PM
60	see earlier comments	6/7/2019 5:39 PM
61	would be nice to have small boat ramp and or stairs to access water	6/7/2019 2:27 PM
62	make designated areas so people don't carve out their own damaging the plants and causing erosion	6/7/2019 1:42 PM
63	a beach/pier	6/7/2019 1:06 PM
64	investments in boat launch/pier	6/7/2019 11:23 AM
65	dock	6/7/2019 9:31 AM

66	Pls don't turn this into a boat dock. It is so beautiful and tranquil now. Pls don't let it become overrun with people and off leash dogs like Red Bud Isle! It is so peaceful now as it is.	6/7/2019 8:24 AM
67	dock or pier for safe kid fishing.	6/7/2019 8:05 AM
68	maintain the vegitation	6/7/2019 6:55 AM
69	Ramps	6/7/2019 6:14 AM
70	Not sure but designated places to sit nearby would be nice.	6/6/2019 10:57 PM
71	Small view areas w/erosion controls, protection of waters edge	6/6/2019 9:55 PM
72	canoe/kayak landings and fishing spots	6/5/2019 9:04 PM
73	Viewpoint to go further into the lake and see more of the shore (similar to a dock).	6/4/2019 3:57 PM
74	Take out the existing fencing around the pavillion at Jesse Segovia and Chicon!	6/2/2019 12:19 PM
75	boardwalk or overlook	5/31/2019 7:52 AM
76	A boating dock	5/30/2019 9:23 PM
77	pier over the water for looking at the water.	5/30/2019 4:28 PM
78	Improved shoreline, maybe a boardwalk or pier like on the other side of the lake.	5/29/2019 4:26 PM
79	Some cuts in the banks that are safe, or overlooks.	5/29/2019 4:23 PM
80	Vantage point, some sloping of the banks in places.	5/29/2019 4:17 PM
81	None	5/29/2019 4:06 PM
82	NA	5/29/2019 3:58 PM
83	Inexpensive kayak rentals.	5/27/2019 9:46 PM
84	See above.	5/25/2019 3:49 PM
85	more docks and manage the trail and vegetation better	5/22/2019 9:52 PM
86	Signs? Clear trails to the water?	5/22/2019 5:58 PM
87	Make it flow. Make it so i can walk in, even if up to my shins.	5/22/2019 3:13 PM
88	Have the boat dock in the lagoon accessible.	5/22/2019 9:21 AM

Q8 Do you have any concerns about the current vegetation at Holly Point?

Answered: 100 Skipped: 144

#	RESPONSES	DATE
1	Need more trash cans	7/11/2019 7:57 AM
2	We need to use low water and pollinator natives. It seems like weeds now.	7/8/2019 11:49 PM
3	no	7/8/2019 11:33 AM
4	no	7/6/2019 9:12 AM
5	Not enough	7/5/2019 4:51 PM
6	Wetlands and habitat protection must be a priority.	7/5/2019 2:14 PM
7	No	7/5/2019 2:11 PM
8	Increase riperian area (bird/fish habitat)	7/5/2019 2:04 PM
9	Lots of weeds - more native plants, wildflowers, etc.	7/5/2019 2:01 PM
10	I love lots of foliage.	7/5/2019 1:56 PM
11	No	7/5/2019 1:51 PM
12	I would love to see a large amount of wildlife to be protected.	7/5/2019 1:49 PM
13	No in particular, but there are a lot if invasives all around Townlake	7/5/2019 1:46 PM
14	Tovo said she likes those who regularly pour large metal drums of toxins at S. 1 St. bridge for Brigid Shea's "the cavazos8" demanding teaching harsh chemical solutions. Sheas insist no Mexican Americans ever lead the Barrientos cultural center, they have to only be "black Irish" or Elfants' Carlos Lopez groups of India, instead.	7/5/2019 1:32 PM
15	Don't know - can't access	7/5/2019 1:14 PM
16	Best maintenance. Plants that detract mosquitos	7/5/2019 1:13 PM
17	Destruction by citizens	7/5/2019 1:05 PM
18	Landscaping	7/5/2019 1:02 PM
19	Poison ivy?	7/5/2019 12:52 PM
20	n/a	7/5/2019 12:43 PM
21	None	7/5/2019 11:55 AM
22	Need more shade	7/5/2019 10:45 AM
23	I would not like to see green space disappear.	7/4/2019 8:38 PM
24	The more, the better	7/4/2019 7:04 PM
25	Please remove any exotic invasive species, like Chinese tallow, China berry, ligustrum and nandina!	7/4/2019 6:26 PM
26	No	7/4/2019 12:40 PM
27	kinda random	7/4/2019 11:59 AM
28	I would love to see invasive species removed and native plants used to replace those removed.	7/4/2019 10:10 AM
29	I would like more trees for shade	7/4/2019 8:37 AM
30	While it is nice to have a natural look, I'd like to see a few places that are open to provide good views of the lake, meaning reduced vegetation along the shore, mostly of invasive tree species/weeds.	7/4/2019 5:48 AM

31	More vegetation that makes it attractive!	7/3/2019 11:09 PM
32	Too much trash	7/3/2019 10:36 PM
33	None-	7/3/2019 8:54 PM
34	Not for me as a fisherman	7/3/2019 8:05 PM
35	No	7/3/2019 5:56 PM
36	Growth usually extends into the trail.	7/3/2019 4:32 PM
37	Nope	7/3/2019 3:20 PM
38	Remove invasives, as applicable	7/3/2019 3:13 PM
39	Safe for animals	7/3/2019 3:02 PM
40	No	7/2/2019 3:22 PM
41	No.	7/1/2019 10:16 AM
42	Too much brush that dies in the heat, needs more diverse, seasonal, and colorful plants and trees	6/26/2019 2:23 PM
43	Parts of it are overgrown.	6/26/2019 1:32 PM
44	there's mustang vine and other invasive. But the trees are lovely	6/22/2019 2:35 PM
45	Not particularly.	6/19/2019 7:44 PM
46	We need more trees.	6/19/2019 3:10 PM
47	No, keep up the native landscaping!	6/18/2019 12:24 PM
48	n/a	6/17/2019 9:24 AM
49	more native plants/trees	6/13/2019 4:15 PM
50	The poison ivy gets a bit out of control. Some maintenance in cutting the ivy back would be helpful not only to visitors, but allow some of the other native plants and wildflowers to flourish in place of the poison ivy.	6/12/2019 7:29 PM
51	Poison Ivy and harmful wildlife	6/11/2019 10:12 AM
52	At certain times of the year, it can be overgrown but when the vegetation is trimmed it's very nice. Tree canopy cover is very important for the area.	6/11/2019 10:02 AM
53	No	6/10/2019 11:19 AM
54	Invasives?	6/10/2019 10:58 AM
55	The current vegetation is very sparse and lacks riparian diversity. Beds of bermuda grass, etc. I strongly support introduction and establishment of more protective, appropriate native plantings. Probably needs soil amendments and/or soil decompaction.	6/10/2019 10:51 AM
56	It is just overgrown and needs to be cut back along specific designated view point areas along shoreline.	6/10/2019 10:22 AM
57	Nope- more fruit trees perhaps	6/8/2019 3:24 PM
58	I am concerned about decreasing vegetation that the wildlife depends on.	6/8/2019 1:50 PM
59	Poison ivy is a concern	6/8/2019 1:31 PM
60	NA	6/8/2019 11:13 AM
61	No	6/8/2019 11:08 AM
62	No	6/8/2019 10:55 AM
63	Could use more butterfly/beneficial insect attracting plants	6/8/2019 10:26 AM
64	need more riparian plants at shoreline	6/8/2019 10:12 AM
65	There is lots of poison ivy.	6/8/2019 10:12 AM
66	I don't recall what is there.	6/7/2019 10:59 PM
67	Poison ivy	6/7/2019 5:57 PM

68	no	6/7/2019 2:28 PM
69	poison ivy and erosion	6/7/2019 1:43 PM
70	don't rip out what's already thriving if it isn't for a specific purpose	6/7/2019 1:07 PM
71	I love running through the native meadows just to the west! continue to keep on top of invasive species.	6/7/2019 9:34 AM
72	poison ivy is prevalent	6/7/2019 9:33 AM
73	Please protect the live oaks and don't plant sycamores to replace live oaks. The live oaks are native and belong here.	6/7/2019 8:26 AM
74	poison ivy bad	6/7/2019 8:06 AM
75	No	6/7/2019 6:15 AM
76	I'm concerned that the current vegetation could be damaged or decreased in volume.	6/6/2019 11:39 PM
77	I don't like the overgrown vegetation at the water's edge.	6/6/2019 11:09 PM
78	The extended brush does make me worry about safety.	6/6/2019 11:00 PM
79	Remove the non-native vegetation	6/6/2019 9:56 PM
80	Lots of poison ivy	6/6/2019 9:33 PM
81	Are we maintaining it?	6/2/2019 12:20 PM
82	no	5/30/2019 4:29 PM
83	no	5/30/2019 9:05 AM
84	Keep as much native plants as possible. Fish need vegetation growing along the banks for habitat. Native vegetation in the park provides habitat for birds and other wildlife.	5/29/2019 4:28 PM
85	Too many invasive species. Not enough views over the water.	5/29/2019 4:23 PM
86	Get rid of invasive species	5/29/2019 4:18 PM
87	Is the soil contaminated?	5/29/2019 4:10 PM
88	Just remove non-native species	5/29/2019 4:06 PM
89	Poison ivy	5/29/2019 4:03 PM
90	Errosion	5/29/2019 3:59 PM
91	Reduce non-native species and increase bird habitat.	5/27/2019 9:47 PM
92	Not all of the vegetation is native. I would like to see more plants that provide foodpbutterflies, especially for the Monarch butterflies. Continue planting edible landscape. Include some pecan trees, many of the Pecan trees planted along the trail are old or not cared for. This is a very important tradition and the trail used to be known for the pecans. This is the state tree.	5/26/2019 3:45 AM
93	I am not familiar with the vegetation. As long as it is native, healthy, and allows reasonable access to the water commensurate with the anticipated use.	5/25/2019 3:51 PM
94	Vegetation is overgrown.	5/23/2019 8:19 AM
95	When it is allowed to grow over 3 feet the lake is not visible and it feels less safe - also poison ivy is visible	5/22/2019 9:54 PM
96	I love all the wildflowers! Keeping them is very important to me.	5/22/2019 5:59 PM
97	No concerns, but would like to see a continuation of a edible landscape with info	5/22/2019 3:16 PM
98	Keep it native, prevent erosion with as natural methods as possible.	5/22/2019 2: PM
99	It's a bit overgrown as you move off the mainland - can hit you while biking	5/22/2019 9:46 AM
55	3	

Q9 What types of improvements to vegetation or plants would you like to see?

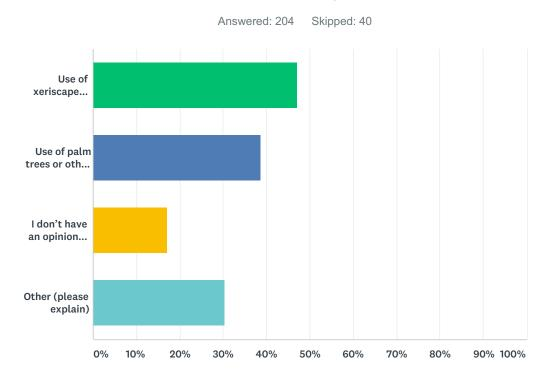
Answered: 104 Skipped: 140

#	RESPONSES	DATE
1	Plants and flowers	7/11/2019 7:57 AM
2	More shade trees	7/9/2019 1:11 PM
3	more tree's to hang hammocks	7/9/2019 11:05 AM
4	More wildflowers, where we could come and take pictures	7/9/2019 7:01 AM
5	more shade	7/8/2019 11:33 AM
6	no opinion	7/6/2019 9:12 AM
7	More wetlands	7/5/2019 4:51 PM
8	Not too much concrete	7/5/2019 2:14 PM
9	Riperian appropriate (Bald cypress, water vegitation)	7/5/2019 2:04 PM
10	Native plants	7/5/2019 1:56 PM
11	None	7/5/2019 1:51 PM
12	Invasive species removal	7/5/2019 1:46 PM
13	Shade trees	7/5/2019 1:14 PM
14	All native	7/5/2019 1:13 PM
15	Flowering Plants, Trees	7/5/2019 1:02 PM
16	Nature plants to include native flowering plants. Plenty of trees to provide natural shade, instead of using canvas overhead shade please.	7/5/2019 12:52 PM
17	Whatever improves the health of the lake ecosystem	7/5/2019 12:43 PM
18	I would like to see more wildness	7/5/2019 11:55 AM
19	Native, natural riparian plantings and lots of shade trees	7/5/2019 10:45 AM
20	More well-managed vegetation. Educational signs/exhibits to educate on the ecosystem around the park.	7/5/2019 9:08 AM
21	Provide labeling of specific plants/trees.	7/4/2019 8:38 PM
22	More Bald Cypress, Cotton Wood, and Pecan. Als0 shrubs like American Beautyberry, Turks Cap and Elbow Bush: flowering shrubs and ground plants!	7/4/2019 6:26 PM
23	More native vegetation	7/4/2019 5:11 PM
24	None	7/4/2019 12:40 PM
25	better maintenance	7/4/2019 11:59 AM
26	I love shade trees and drought tolerant demonstration gardens for people to view.	7/4/2019 10:10 AM
27	I would like to see more habitat for improved biodiversity	7/4/2019 8:37 AM
28	Additional shade plants where practical	7/4/2019 6:39 AM
29	More vegetation that makes the park stand out.	7/3/2019 11:09 PM
30	Native but love the wild grapes. More wild grapes.	7/3/2019 10:36 PM
31	add flowers! & flower trees	7/3/2019 8:54 PM
32	Water lilies, fish habitat	7/3/2019 8:05 PM

33	Anything to protect the shore from erosion, keep the water cool, filter pollutants, and restore its natural state.	7/3/2019 7:08 PM
34	Palm trees provide a welcoming and beautiful landscape.	7/3/2019 6:40 PM
35	More trees.	7/3/2019 5:56 PM
36	Palms	7/3/2019 5:26 PM
37	Maybe something that can help with water drainage after storms	7/3/2019 4:32 PM
38	Native plants should be prioritized along with hardy palm trees in keeping with the the planting history of this part of East Austin.	7/3/2019 3:49 PM
39	Native riparian species in the landscaping choices, Bald Cypress trees	7/3/2019 3:46 PM
40	Native	7/3/2019 3:20 PM
41	Biodiversity, increased shade, pollinators and fruit trees; TTF does this very well	7/3/2019 3:13 PM
42	More shade trees	7/3/2019 3:10 PM
43	More planned landscape design, sculptures and community representation	7/3/2019 3:02 PM
44	More native plants and more riparian area.	7/3/2019 2:33 PM
45	Limit overgrowth	7/2/2019 3:22 PM
46	As far as landscaping, a large portion of Metz Neighborhood Park was under water this weekend, including the Gaga Ball court.	7/1/2019 10:16 AM
47	See above	6/26/2019 2:23 PM
48	I love the big trees! Please keep those safe.	6/26/2019 1:32 PM
49	Along the waterline, when the yellow buildings that were part of the power plant are finally removed, shade trees would be wonderful.	6/22/2019 2:35 PM
50	Large shade trees, reeds and grasses.	6/19/2019 7:44 PM
51	I would love to see more trees and plants.	6/19/2019 3:10 PM
52	n/a	6/17/2019 9:24 AM
53	less non-native vegetation	6/13/2019 4:15 PM
54	Leave it as it is but add the ADA requirement. Monthly trash and poison ivy control is all that is needed outside of the ADA requirements.	6/12/2019 7:29 PM
55	I would like to see more native plants, and perhaps places to attract turtles. They are fun to watch.	6/11/2019 7:40 PM
56	Texas native plants that don't need water, butterfly bushes and milkweed, roses	6/11/2019 10:12 AM
57	Keep native habitat as much as possible.	6/10/2019 11:19 AM
58	Native plants	6/10/2019 10:58 AM
59	Additional trees	6/10/2019 10:55 AM
60	More wetland areas.	6/10/2019 10:22 AM
61	Fruit trees and less poison ivy	6/8/2019 3:24 PM
62	Keep native plants.	6/8/2019 1:50 PM
63	More native plant and good shade	6/8/2019 1:31 PM
64	More native plants/tress/vegetation	6/8/2019 12:03 PM
65	NA	6/8/2019 11:13 AM
66	Na	6/8/2019 11:08 AM
67	More flowers.	6/8/2019 10:55 AM
68	more natives, and trees	6/8/2019 10:12 AM
69	We pick up trash every visit. The trash cans are almost always over flowing, the ball field dugouts	6/8/2019 10:12 AM

70	More emphasis on native plants. But when you do plant, please take care of the plants. It is horrific to see the amazing plants on the trail near Altas now overgrown with weeds already - those there last year were done in by weeds, they pulled them out, replanted which was costly, and the same thing is happening now. Don't plant if you can't care for what you do plant.	6/7/2019 10:59 PM
71	natural vegetation/native trees and wildflowers	6/7/2019 1:07 PM
72	more native plants, invasive removal, remove poison ivy	6/7/2019 9:33 AM
73	Removal of non-native species and encouragement for native species to flourish.	6/7/2019 9:19 AM
74	More live oaks or pecan trees.	6/7/2019 8:26 AM
75	remove invasives where not stabilizing slopes	6/7/2019 8:06 AM
76	remove exotic invasiveslike bamboo	6/7/2019 6:58 AM
77	I would like more vegetation that provides for privacy.	6/6/2019 11:39 PM
78	more low shrubs, more trees, re-seed the large lawns	6/6/2019 11:09 PM
79	It is going to be difficult to keep the "wild" beauty with safety concerns. Low level xeriscaping.	6/6/2019 11:00 PM
30	Native plantings, riparian restoration	6/6/2019 9:56 PM
31	needs to be an investment in trees there to create better shade	6/5/2019 9:05 PM
82	More shade from trees.	6/4/2019 3:58 PM
83	Clean up the ball moss on the existing trees.	6/2/2019 12:20 PM
84	More native wildflower and riparian habitat. more educational signage	5/31/2019 7:53 AM
85	More quality hardwood trees ncluding live oak and red oak trees.	5/30/2019 9:25 PM
86	native plants, butterfly garden, hummingbird garden.	5/30/2019 4:29 PM
87	Let it grow wild. Use native plants only.	5/29/2019 4:28 PM
88	Remove invasive species.	5/29/2019 4:23 PM
89	More low plants to allow vistas across the water.	5/29/2019 4:18 PM
90	Take out poison ivy.	5/29/2019 4:14 PM
91	Intentional planting - drought, erosion prevention	5/29/2019 4:10 PM
92	Native shade trees	5/29/2019 4:06 PM
93	A mix of native plants conducive to pollinators	5/29/2019 4:03 PM
94	Protecting Soil	5/29/2019 3:59 PM
95	Ooo! Yes drought-tolerant plants and have water conservation & watershed protection post signage about the work those plants are doing.	5/29/2019 3:45 PM
96	see above	5/27/2019 9:47 PM
97	Not all of the vegel would like to see more plants that provide food for buterflies, especially for the Monarch butterfly. Continue planting edible landscape. Include some pecan trees, many of the Pecan trees planted along the trail are old or not cared for. This is a very important tradition and the trail used to be known for the pecans. This is the state tree.	5/26/2019 3:45 AM
98	See above.	5/25/2019 3:51 PM
99	Open view of lake should be a priority.	5/23/2019 8:19 AM
100	More flowering plants!	5/22/2019 9:54 PM
101	Maybe a grassy areas to sit on?	5/22/2019 5:59 PM
102	more edible plants from canopy to ground. Info on the plants and importance of the vegetation, broken down into simplest forms for the masses that are less educated	5/22/2019 3:16 PM
103	Please don't "pave paradise" in order to make it more appealing to non-locals. Don't turn it into a tourist attraction.	5/22/2019 2:52 PM
104	More native waterfront plants.	5/22/2019 9:22 AM

Q10 Are there specific types of plants you'd like to see used in the landscaping?



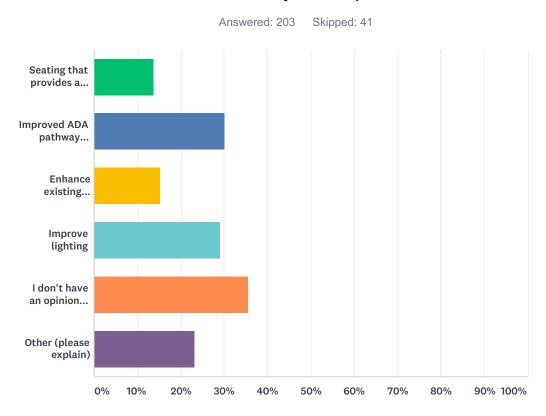
ANSWER CHOICES		RESPONSES	
Use of xeriscape plants (agaves or other drought-tolerant)	47.06%	96	
Use of palm trees or other plants common to the neighborhood	38.73%	79	
I don't have an opinion about this.	17.16%	35	
Other (please explain)	30.39%	62	
Total Respondents: 204			

#	OTHER (PLEASE EXPLAIN)	DATE
1	Palm trees don't make a lot of local sense and offer little needed shade to people and places, to cool streets and parking lots.	7/8/2019 11:49 PM
2	Use of Xeriscape plants - No!	7/5/2019 2:14 PM
3	Riperian appropriate (Bald cypress, water vegitation)	7/5/2019 2:04 PM
4	Please use native plants to help preserve animal life and natural habitats.	7/5/2019 1:46 PM
5	Plants that will prevent erosion of the soil along LBJ Lake. Concrete barriers (are they costly?). Plants native to Texas, drought-tolerant.	7/5/2019 1:02 PM
6	Use if indigenous, low maintenance drought tolerant native plants	7/5/2019 12:56 PM
7	All natural looking. Appropriate natural to Austin vegetation is always important for visual beauty. Please plant shade trees. Also some Purple (deep purple) crepe myrtle. Use of Feng Shui principles in the landscaping + overall design of bench placement, walkways, art, etc:) Keep the East Austin, Hispanic, vibe in the entire concept. Cherish the neighborhood history.	7/5/2019 12:52 PM
8	Canna lily seeds.	7/4/2019 8:38 PM
9	Water-front, naturally occurring and native fauna	7/4/2019 7:04 PM

10	Please see my response to previous question.	7/4/2019 6:26 PM
11	Fine as is	7/4/2019 12:40 PM
12	I would like to see all kinds of native plants that grow well along the hike and bike trail	7/4/2019 8:37 AM
13	Pine trees	7/3/2019 11:09 PM
14	Native species.	7/3/2019 9:03 PM
15	Native plants, not invasive, nor ones inappropriate for our climate, irrespective of what might be planted in the neighborhood.	7/3/2019 7:08 PM
16	I would love to see more native wildflowers.	7/3/2019 5:56 PM
17	Natural / native plants in the landscaping; no invasive species.	7/3/2019 4:05 PM
18	Flowering trees like Mexican Plums. Redbud. Huisache. Bauhinia. Mountain Laurel.	7/3/2019 3:49 PM
19	Native ones.	7/1/2019 10:16 AM
20	More seasonal and flowering plants and trees	6/26/2019 2:23 PM
21	Natives. For many people "xeriscape" means succulents and gravel, which are not native to the Backland Prairie habitat on this part of Austin. Oaks, cottonwoods and pecan trees. Palmettos redbuds and dogwoods understory.	6/22/2019 2:35 PM
22	Who doesn't love a palm tree! But mountain laurel smells nice and lantana grows like crazy and provides color for months.	6/19/2019 7:44 PM
23	no palm trees	6/13/2019 4:15 PM
24	Just native plants	6/13/2019 3:10 PM
25	Keep the native plants there. Why would we spend money on removing native plants in order to place plants that could not survive the seasonal flooding that occurs int he area along with the seasonal drought? Native plants in that area are able to handle the extreme conditions along the shoreline of the river. Changing the landscape there could result in dangerous run off, flooding, and other disasters in that area or down stream.	6/12/2019 7:29 PM
26	trees that bloom like on other parts of trail	6/12/2019 11:30 AM
27	try to use plants native to this region of Texas	6/11/2019 7:40 PM
28	Texas native plants that don't need water, butterfly bushes and milkweed, roses	6/11/2019 10:12 AM
29	Larger trees that will provide shading. Palms are really not appropriate for central Texas.	6/10/2019 12:47 PM
30	Native plants please.	6/10/2019 11:19 AM
31	Native to TX	6/10/2019 10:58 AM
32	Other trees that will provide shade in the long-term.	6/10/2019 10:55 AM
33	Please use climate tolerant plants that do not require extensive maintenance. The riparian area will support more hydic plants along the shore, so may no just need to be xeric. But a good plant community to protect and nurture soil would be optimal. Palm tress might be appropriate. I'm not a plant expert so leave this in the more experienced hands of landscape restoration professionals.	6/10/2019 10:51 AM
34	Native plants, maybe some wetland education areas.	6/10/2019 10:22 AM
35	Fruit/veggie plants/trees that are drought tolerant and do well here: Loquats, mustang grapes, mulberries, etc	6/8/2019 3:24 PM
36	Native plants, good erosion control, good pollutant filter plants, good Wildlife habitats	6/8/2019 1:31 PM
37	Shade trees, hardy natives	6/8/2019 12:03 PM
38	More flowering trees and plants.	6/8/2019 10:55 AM
39	native	6/8/2019 10:12 AM
10	No palm trees - use xeriscape - native grasses, salvias, etc.	6/7/2019 10:59 PM
1	native species	6/7/2019 2:28 PM
12	native plants that readily re-seed, similar to those in the meadow west of this area.	6/7/2019 9:34 AM

43	Native plants	6/7/2019 9:33 AM
44	Leave it to flourish as naturally as possible.	6/7/2019 9:19 AM
45	Agaves aren't native to a shoreline. Pls don't open the shoreline to xeriscaping. The land is beautiful as it is.	6/7/2019 8:26 AM
46	cypress along water's edge or slightly deeper to maintain slope stability	6/7/2019 8:06 AM
47	use native flowering trees and plants that will attract butterflies, bees, and other pollinators. Mountain Laurels, Texas Lilac, salvia, esperanza, etc	6/7/2019 6:58 AM
48	Some bright flowers/cacti that thrive in the sun (thinking of the tall orange flowers that thrive in the sun). Not too many cacti that can be imposing, painful if run into, and grow big. Good for site lines though.	6/6/2019 11:00 PM
49	Native plants	6/6/2019 9:56 PM
50	trees	6/5/2019 9:05 PM
51	Stay natural	5/30/2019 8:23 PM
52	Keep lots of shade trees.	5/30/2019 6:47 AM
53	Please no agaves planted by path.	5/29/2019 4:14 PM
54	Native shade trees	5/29/2019 4:06 PM
55	native pollinator friendly	5/29/2019 4:03 PM
56	Bird friendly vegetation.	5/27/2019 9:47 PM
57	Pollinator plants coordinated with the seasons. Plant more pecan trees or other edible plants.	5/26/2019 3:45 AM
58	More flowering plants	5/22/2019 9:54 PM
59	Native plants that are draught tolerant and appropriate for ecosystems	5/22/2019 4:41 PM
60	more edible plants.	5/22/2019 3:16 PM
61	I don't see how "palm trees" and "other plants common to the neighborhood" belong in the same sentence. Palms are not native. Need to use natives. Pecans thrive near water.	5/22/2019 2:52 PM
62	Native plants.	5/22/2019 9:22 AM

Q11 Should Holly Point's proximity to the adjacent baseball fields be considered in the design? If so, what changes would you like to see that would enhance your experience?



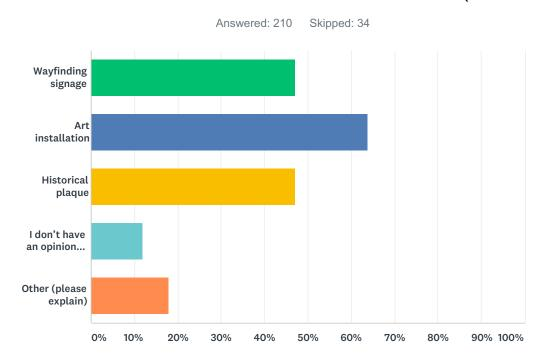
ANSWER CHOICES	RESPONSES
Seating that provides a clear view of the ball field	13.79% 28
Improved ADA pathway connecting ball field to Holly Point	30.05% 61
Enhance existing fencing	15.27% 31
Improve lighting	29.06% 59
I don't have an opinion about this.	35.47% 72
Other (please explain)	23.15% 47
Total Respondents: 203	

#	OTHER (PLEASE EXPLAIN)	DATE
1	The baseball fields are annoying and seem to get little use and are otherwise fenced off but high water use areas. It seems outdated. We need more active and adaptable uses.	7/8/2019 11:53 PM
2	Should be blocked from view but easy access	7/5/2019 2:15 PM
3	Keep it subtle.	7/5/2019 2:11 PM
4	Natural/native area below the ball parks not integrated a single space (don't make part of ball parks)	7/5/2019 2:05 PM
5	Lighting - dark sky compliant.	7/5/2019 1:46 PM
6	Are all the fields needed? I never see more than one in use at a time.	7/5/2019 1:18 PM

7	Steady, over all maintenance	7/5/2019 1:13 PM
8	Seating with a view across to the ball field would be an instant photo opportunity for affluent social media influencers which could draw more attention to the success of the project	7/5/2019 9:10 AM
9	Ball fields and shoreline activities are not truly related, though certainly a peaceful visit to the shoreline before or after a game could benefit the experience. Please make these areas separate and equal!	7/4/2019 6:33 PM
10	Visitors to the ball field should also have views of the water	7/4/2019 5:37 PM
11	No changes. Why is that not an option - this is leading the witness!	7/4/2019 12:44 PM
12	more landscaping integrated around the ball fields so they don't seem so disconnected to the park	7/4/2019 12:01 PM
13	Make it easier to go around the ball field.	7/4/2019 10:46 AM
14	I think money would be better spent focusing on the trail and park itself. Baseball is quickly losing popularity along young people. It seems likely that the community will be talking about removing baseball facilities in a few years time. If it does not materially impact the cost then I am not opposed to improving the interface with the ballfields.	7/4/2019 6:44 AM
15	I think the fields are important but a bit of an eye sore. It would be nice to have some thoughtful fence and landscaping between them.	7/3/2019 10:38 PM
16	I don't use the ball fields. Wouldn't soccer fields be more appropriate for the culture of the neighborhood?	7/3/2019 7:11 PM
17	Can you add art to the baseball fencing please?	7/3/2019 5:58 PM
18	I think homers might hit people in the new path	7/3/2019 4:33 PM
19	l'm	7/3/2019 3:47 PM
20	No, don't connect them.	7/2/2019 5:28 PM
21	No, I do not want it to be linked to the baseball fields. This park area should be its own separate point. Serene, peaceful, and not crowded.	7/2/2019 3:24 PM
22	Taking care of the ball fields and court. This weekend, home plate on one was under water. There was grass growing in the infield of another ball. The courts had nets that were rags.	7/1/2019 10:22 AM
23	More pervious parking areas off street to accommodate overflow during special events that often occur at the same time at the ball fields, Camacho Center and Fiesta Gardens by installing a large gate on the west end of Fiesta Gardens. This area is rarely used and with new amenities coming, we'll need more off street parking.	6/26/2019 3:01 PM
24	With SO MANY baseball field here and at Krieg, I'd like to see the effect mnimized. Most days those fields just sit vacant, locked off behind fencing, unavailable for use.	6/22/2019 2:44 PM
25	There is no need to have a few of the baseball fields. I just can't see what purpose it would have.	6/19/2019 3:12 PM
26	the point should be kept separate from the adjacent amenities as possible. The Point should be a stand alone experience.	6/13/2019 4:24 PM
27	No. The only consideration is the trash and run-off from the baseball fields into the river and surrounding landscape. Lots of trash and litter can be found near the water by the baseball fields. Bathroom runoff into the water and surrounding landscape also occurs in that area, which should be improved.	6/12/2019 7:36 PM
28	I think that the two should be independent as areas of use but access should be provided	6/12/2019 11:40 AM
29	I wish that the fields were multisport and not sport specific.	6/11/2019 10:03 AM
30	Like it as is. Obviously we need lots of parking at ball fields.	6/10/2019 11:21 AM
31	More trash cans with lids. There is always a lot of trash after games.	6/10/2019 10:23 AM
32	Access- not for cars but for walkers, runners, wheechairs.	6/8/2019 3:27 PM
33	I would prefer that it was a more nature are than it being absorbed by the baseball fields	6/8/2019 1:34 PM
34	I don't think so. The existing fences keep the abundance of trash from blowing down into the lake.	6/8/2019 10:21 AM
35	prefer no link to ballfields	6/8/2019 10:14 AM

36	Yes baseball is a well used component and should be highlighted, the fields are a bit ratty and could use more care	6/7/2019 1:47 PM
37	no, if anything, it should be a refuge for the neighborhood	6/7/2019 1:08 PM
38	Please keep the wild, natural feel to this area without cutting anything but the invasive vegetation. It is a beautiful gem now so we don't need more pavement (except what is required by the wonderful 1991 ADA by all means).	6/7/2019 8:30 AM
39	Limit infrastructure for fields to that needed for youth and community teams. Avoid overbuilding	6/6/2019 9:58 PM
40	Watching a ball game is not in the same vein as enjoying nature. There is always a lot of trash left around the fields after a game I would hate to see in the Holly Point area.	5/29/2019 4:16 PM
41	Leave more natural	5/29/2019 4:07 PM
42	No, I see the audience for these two areas as being very different	5/29/2019 4:03 PM
43	I don't see a need to limit vegetation in order to access the ball field.	5/27/2019 9:49 PM
44	Maintain the ball fields - do not eliminate them.	5/22/2019 9:55 PM
45	Don't let the few very vocal community members drown out our voices. These people are not progressive and hate change! Connectivity is needed!	5/22/2019 6:03 PM
46	Lighting should be pedestrian scale, not huge bright lighting.	5/22/2019 3:26 PM
47	No, the ball fields should not be figured into the design of Holly Point other than a regular park path connecting the two areas.	5/22/2019 2:56 PM

Q12 What elements (if any) would you like to see incorporated into the design to recognize the area's cultural history, the Tejano Music Legends Trail, or a connection between the Holly Point area and the Emma S. Barrientos Mexican American Cultural Arts Center (ESB-MACC)?



ANSWER CHOICES	RESPONSES	
Wayfinding signage	47.14%	99
Art installation	63.81%	134
Historical plaque	47.14%	99
I don't have an opinion about this	11.90%	25
Other (please explain)	18.10%	38
Total Respondents: 210		

#	OTHER (PLEASE EXPLAIN)	DATE
1	It's a park. Can we PLEASE leave politics out of the equation?	7/9/2019 1:14 PM
2	All of these!	7/8/2019 11:53 PM
3	That African Cultural Center be quickly founded. So that SW African citizens do not have to say they are otherwise, split up the Asian American Cultural Centers fast. And have a Russian American Center let Sydney Monas, UT Russian Dept. Aid.	7/5/2019 1:34 PM
4	Consistent features (eg use of stone for seating)	7/5/2019 1:18 PM
5	Solar powered electrical charging stations.	7/5/2019 1:13 PM
6	Repurpose and utilize the beautiful, closed bldg. on Nash H. St. (across from Martin Park) for cultural history and events center (used by AFD in past - before closed)	7/5/2019 12:57 PM
7	Keep the history intact.	7/5/2019 12:53 PM
8	Utilize the bridges for local art iconography.	7/4/2019 6:33 PM

9	Great cities are made by great public places. Let's make some public places that honor/educate about the history and culture of this area	7/4/2019 5:37 PM
10	I'd like to see a really dynamic and interactive art or light installation as well as murals by local artists	7/4/2019 8:39 AM
11	I would prefer the park and trail to be nature centric, not a human history education space.	7/3/2019 3:21 PM
12	Public art should be procured through TTF to directly hire artists with ties to neighborhood and hispanic culture; AIPP is a great program but their procurement process doesn't allow for this level of specificity.	7/3/2019 3:15 PM
13	Cover the walls with art of any kind. Hide that graffiti.	7/1/2019 10:22 AM
14	This area is included in the strategic plan for the Tejano Healthy Walking Trails which has incorporated all of the Tejano Music Legends sites and the MACC. This area is known as Phase 3, Route B in the Tejano Healthy Walking Trails strategic plan. There should be an interpretive kiosk that tells the story of LBJ's efforts to electrify Central Texas by building hydro-electric dams along the Colorado River when he was the Texas Director of the federal National Youth Service Administration. Contact Brian McNerney at the LBJ Presidential Library Archives to assist with photos and more.	
15	the tenant trail is very nice the way it is. It's obvious, but integrated into the natural surroundings. There are already lots of plaques, and art installations all along the way. Leave it as it is	6/22/2019 2:44 PM
16	depends on what exactly is the mission/purpose of existing pans for the TMLT	6/13/2019 4:24 PM
17	The latinx community has lived on this land and helped preserve it throughout the city's history. Any changes or projects should be discussed in length with the community to ensure that they are represented and that the land continues to thrive in the fashion it has due to hard work and care by the latinx community.	6/12/2019 7:36 PM
18	I live in Holly in a 1911 house built as part of the original Drive Park addition. the first occupant of the house was a fireman of German decent. I understand some neighbors views on it being "their" neighborhood. I think I live in AUSTIN and I am not in favor of divisive edification of one cultural group over another. PLEASE minimize any "cultural" stuff so we can all live in AUSTIN.	
19	perhaps some public art that extends or complements the Tejano Music pieces that are found further west.	6/11/2019 7:42 PM
20	Work w/caminos teens @ ESB-MACC to come up with co/historical art piece dedicated to neighborhood. 6/10/2019 1	
21	Historical story boards	6/9/2019 3:53 PM
22	Please no more iconographic statues or commemorative plaques. Love the sculptures that people can walk around and touch. No more statues of people please.	6/8/2019 3:27 PM
23	Wayfinding signagae and art installations	6/8/2019 1:34 PM
24	I would like to see more murals or artwork representing the neighborhood	6/8/2019 11:10 AM
25	Something on the history of the Holly Street Plant, the work of PODER, and perhaps murals would be awesome!	6/7/2019 11:00 PM
26	I am there every day and I rarely see anyone pay attention to Legends Trail or the Arts Center	6/7/2019 1:47 PM
27	Keep it simple. Let nature speak for itself.	6/7/2019 8:30 AM
28	rename Flaco Jimenez point including signage about Flaco's influence on Tejano and non-Tejano 6/7/2019 8:08 (Texas Tornados) music.	
29	The history of the neighborhood should be honored and exemplified through art that is made by artists from these cultural communities.	6/6/2019 11:40 PM
30	Retain a natural character	6/6/2019 9:58 PM
31	Leave more natural	5/29/2019 4:07 PM
32	Naming features after community leaders or youth program of pard activities	5/29/2019 5:08 AM
33	Label some of the native plants.	5/26/2019 3:49 AM
34	The less signs the better.	5/23/2019 8:20 AM

35	The art installations disappear after a very short time - we need more art in the park.	5/22/2019 9:55 PM
36	As long as Bertha Delgado doesn't receive any contracts! She is a criminal and steals money from artists she claims to represent.	5/22/2019 6:03 PM
37	Besides Wayfinding to other sources of historical information, don't clutter this small area. Keep it natural.	5/22/2019 2:56 PM
38	ì	5/22/2019 9:48 AM

Q13 Are there any other comments you'd like to share regarding the design of Holly Point?

Answered: 60 Skipped: 184

#	RESPONSES	DATE
1	Benches next to the water (without a trash can next to them). Trash cans can be place at different points. I'm also a photographer and there's nothing pretty about a nice couple sitting on a bench and then a trash can next to them. Thanks!	
2	We need less parking and more transit, cycling, active transportation. A shuttle bus could make a loop through the new RBH center and up to Metro buses on Chavez at least every 15 min. We need to test the water at the lagoon for chemicals and scan the bottom for junk cars as used to be common in old Austin for these to be dumped. Thank you for collecting insight!	7/8/2019 11:53 PM
3	A wider bridge would be nice.	7/6/2019 9:13 AM
4	No	7/5/2019 4:51 PM
5	Please- no new parking. We do not need another waterfront parking lot paving over the previous sliver of parkland. It would be great if the existing parking could go away or be pushed back, too.	7/5/2019 1:18 PM
6	Keep Austin Weird.	7/5/2019 1:13 PM
7	More benches, better litter control	7/5/2019 1:05 PM
8	Make sure wheelchairs can get around throughout the area.	7/5/2019 12:53 PM
9	Please focus on the shoreline / lakeside experience for wildlife landscapes, and peaceful cultural 7/4/2019 6:33 Please focus on the shoreline / lakeside experience for wildlife landscapes, and peaceful cultural 7/4/2019 6:33 Please focus on the shoreline / lakeside experience for wildlife landscapes, and peaceful cultural 7/4/2019 6:33 Please focus on the shoreline / lakeside experience for wildlife landscapes, and peaceful cultural 7/4/2019 6:33 Please focus on the shoreline / lakeside experience for wildlife landscapes, and peaceful cultural 7/4/2019 6:33 Please focus on the shoreline / lakeside experience for wildlife landscapes, and peaceful cultural 7/4/2019 6:33 Please focus on the shoreline / lakeside experience for wildlife landscapes, and peaceful cultural 7/4/2019 6:33 Please focus on the shoreline / lakeside experience for wildlife landscapes in the shoreline / lakeside experience for wildlife landscapes in the shoreline / lakeside experience for wildlife landscapes in the shoreline / lakeside experience for wildlife landscapes in the shoreline / lakeside experience for wildlife landscapes in the shoreline / lakeside experience for wildlife landscapes in the shoreline / lakeside experience for wildlife landscapes in the shoreline / lakeside experience for wildlife landscapes in the shoreline / lakeside experience for wildlife landscapes in the shoreline / lakeside experience for wildlife landscapes in the shoreline / lakeside experience for wildlife landscapes in the shoreline / lakeside experience for wildlife landscapes in the shoreline / lakeside experience for wildlife landscapes in the shoreline / lakeside experience for wildlife landscapes in the shoreline / lakeside experience for wildlife landscapes in the shoreline / lakeside experience / lakeside exper	
10	Giddy up	7/4/2019 5:37 PM
11	This is less of an opinion survey than a survey of what choices we support among those already 7/4/2019 12:44 PN decided as being best.	
12	I am so excited that the city is turning this area over for park development.	7/4/2019 11:24 AM
13	No 7/4/2019 11:10 AM	
14	You're doing a great job at improving the mobility in Austin! Keep up with the good work! Thanks a lot!	7/4/2019 10:46 AM
15	Have an in-austin architect/landscape architect design the space	7/3/2019 8:56 PM
16	Recommend improvement to the only real boat ramp to the entire lake	7/3/2019 8:06 PM
17	This is an area on the hike and bike trail that I feel most unsafe because few Austin athletes continue to this part of the trail. It's not a safe area, and it'd be great to see it become safer, so the entire 10 mile loop is accessible to everyone. I'm hoping upgrading the trail in this area will bring more families, runners, and cyclists.	7/3/2019 6:48 PM
18	No. Thank you for asking.	7/3/2019 5:58 PM
19	Great to see the area get a makeover!	7/3/2019 4:33 PM
20	Leave it as peaceful as it already is. 7/2/2019 5:28 PM	
21	The design should be an enhancement for the neighborhood and should not aim to increase 7/2/2019 3:24 PM visitors. Please do not make this into a high-volume part of the area.	
22	I walked from the dam in the east to the Festival Beach Boat Ramp this past weekend. There was a LOT of graffiti, including 20 foot sections of wall and a sign that was supposed to warn people about dangerous traffic at a crossing! The fields/courts were in disrepair, with flooding on the fields, grass in the infield, and nets in tatters. Metz neighborhood park had sections under water.	

23	Do not allow people affiliated with El Concilio, East Town Lake Citizens and PODER to speak for the all the people and groups in the neighborhoods along Holly Shores. They were very disrespectful of staff, consultants and community members who wanted to engage with that Master Planning process. Many people were intimidated and quit attending meetings because of their tactics. Do not entertain any discussions about "naming" any parts of this site after any person or entity during this process or you will be playing into politics that have doomed improvements on our side of the river for decades. Leave the questions about naming to the City Council, I beg you to please take this advice seriously. I've already heard rumors that the point will be named for members of the disgraced Brown Berets.	6/26/2019 3:01 PM
24	While development of this little piece of the trail is a good start, the biggest need for safety and enjoyment of use is a decent pedestrian/jbike/viewing bridge near Pleasant Valley. The Pfluger Bridge is a good model for what is needed there. I realize several years back there was a lot of neighborhood disagreement about where one should go. But the neighborhood had changed, the trail has changed, and the daily users of this area have increased expodentially. I hope this project gets moved up on the list.	6/22/2019 2:44 PM
25	May be out of scope, but having the trail go around the ball fields on the lake side would be an improvement.	6/19/2019 7:53 PM
26	Would love to see more palm trees and a connection to the hike and bike trail. Would love for there to be a pedestrian overlook at the water and perhaps a small boardwalk area.	6/19/2019 3:12 PM
27	no	6/17/2019 9:26 AM
28	For some people, this is the closest river access to their residences. Though those in the immediate area are likely to use the park more than those who live farther away, it's essential to better serve longer distance visitors, too. (E.g., I live near Airport & I-35.)	6/16/2019 6:06 PM
29	Isn't just like the City to begin the move for the design of Holly Point now that the area has been gentrified. It's a shame that the original residents never got to benefit from their hard and labored work of closing down that facility.	6/13/2019 4:24 PM
30	Keep the land as close to what it is and improve the land by adding ADA required amenities, maintaining the poison ivy so that it is safe for visitors and so other native plants can thrive in the place of the ivy, routine trash and litter clean ups, watching the waste going into the water from surrounding homes, roads, and the baseball field.	
31	along the trail making the flow of the river/lake wash through festival beach would improve the area.	6/12/2019 11:40 AM
32	Problem solve w/community stakeholders-how to get more neighbors here.	6/10/2019 11:00 AM
33	Wayfinding signs and maps, showing, educating about the area would be very welcomed.	6/10/2019 10:52 AM
34	Connecting the trail and being able to hang out by the water is what I'm looking for. Not sure if it's even feasible, but a public beach where you could swim would make Holly Point a destination within Austin that I would visit multiple times a week.	6/8/2019 6:16 PM
35	Again, more access but keep as wild as possible. I love the wildflowers and trees.	6/8/2019 3:27 PM
36	Please make a ecologically minded area where people can enjoy peaceful and uncrowded areas for wildlife watching and relaxing	6/8/2019 1:34 PM
37	NA	6/8/2019 11:13 AM
38	Keep the culture in the designs	6/8/2019 11:10 AM
39	Please consider the park use by seniors and handicapped people.	6/8/2019 10:56 AM
	Shade or rain protection	6/8/2019 10:28 AM
40		
40	Holly Point is a very peaceful natural experience as is. It has been an unofficial off leash area used by adjacent neighbors. For the most part, everyone is a responsible dog owner. There is an occasional exception. Holly Point is and has been a jewel for all kinds of uses, picnic, fishing, and unofficial off leash dog play area. Will someone please see the importance of this and advocate for bank stabilization required for preservation of this natural resourceand make this an official off leash area for well behaved dogs and their humans. Please	6/8/2019 10:21 AM

43	make it harmonious and as nice as the parks are west of I-35. Highlight and care for the beautiful trees, some of the best in the city. Please do something with Fiesta Gardens and the cover there, could be so much better. The lagoon is a ghost town and could be a showpiece	6/7/2019 1:47 PM
44	Again, please retain the wildness of this area. The ball fields are already enough civilization for this precious piece of shoreline. Leave it in a natural state with just a trail. That is all we need rather than some big paved, boat area or party area. There are plenty of open spaces already for picnics in this area.	6/7/2019 8:30 AM
45	I don't want to see facilities created for large events or large vendors to sell products. For any concessions, local sourcing should be given preference. I don't want another Zilker Park.	6/6/2019 11:11 PM
46	Let's get it done!	6/2/2019 12:21 PM
47	no	5/30/2019 4:30 PM
48	Make it nice. Keep it wild. Light it up (for safety).	5/29/2019 4:28 PM
49	Alignment with natural habitat.	5/29/2019 4:20 PM
50	It is a natually beautiful area that could use better accessibility without an over-do.	5/29/2019 4:16 PM
51	The amount of natural elements makes east side special. One built on we cannot get nature back.	5/29/2019 4:07 PM
52	History of the neighborhood	5/29/2019 3:59 PM
53	Places for public gathering	5/29/2019 5:08 AM
54	Improve connection between east and west sides of the trail.	5/27/2019 9:49 PM
55	Have some shade, it is very hot. A water fountain would be nice.	5/26/2019 3:49 AM
56	There are not.	5/25/2019 3:52 PM
57	We don't need any expensive equipment or restaurants - just upgrades to the existing park and improvement of trail.	5/22/2019 9:55 PM
58	The primary use of this area is the hike and bike trail. So that should be the primary consideration: 5/22/2019 3:26 P keeping the trail very direct and wide.	
59	A lot of people have dogs in the area and open run area (not fenced in) is something we all want	5/22/2019 3:17 PM
60	Please make an extra effort to get this kind of feedback from long-time residents near the area.	5/22/2019 2:56 PM

Q14 Name (first and last)

Answered: 208 Skipped: 36

#	RESPONSES	DATE
1	Robert Spierto	7/11/2019 7:58 AM
2	Angelo guadagnoli	7/9/2019 1:16 PM
3	Michael Gonzalez	7/9/2019 11:06 AM
4	Robert Hyland	7/9/2019 8:36 AM
5	Arman Salami	7/9/2019 7:05 AM
6	Donna Travis	7/9/2019 1:17 AM
7	Nick Littlejohn	7/8/2019 11:54 PM
8	thomas lorenz	7/8/2019 12:41 PM
9	Drew Wilson	7/8/2019 11:35 AM
10	Brian Kosicki	7/8/2019 11:28 AM
11	Robin Dahlheim	7/6/2019 9:14 AM
12	Justin Smith	7/5/2019 4:52 PM
13	Brad Groves	7/5/2019 4:41 PM
14	Renee Lopez	7/5/2019 2:15 PM
15	Mark Rogers	7/5/2019 2:12 PM
16	Lee Gersham	7/5/2019 2:10 PM
17	Crisene Casper	7/5/2019 2:08 PM
18	Matt Lingvai	7/5/2019 2:06 PM
19	Kristen Hotopp	7/5/2019 2:01 PM
20	Janet Roberts	7/5/2019 1:56 PM
21	William Hodge	7/5/2019 1:55 PM
22	Cole McDonnell	7/5/2019 1:52 PM
23	Taylor Clark	7/5/2019 1:49 PM
24	Kelly West	7/5/2019 1:47 PM
25	Gilberto Quiroz Jr.	7/5/2019 1:42 PM
26	Rebecca Baun	7/5/2019 1:40 PM
27	No name	7/5/2019 1:37 PM
28	Anon y mous	7/5/2019 1:19 PM
29	Angela Porfirio	7/5/2019 1:13 PM
30	Charles Waldrep	7/5/2019 1:05 PM
31	Joyce Kelley	7/5/2019 1:02 PM
32	Cynthia Janis	7/5/2019 12:59 PM
33	Marsha Jean	7/5/2019 12:54 PM
34	William Lisska	7/5/2019 12:44 PM
35	Matthew Rizzo	7/5/2019 12:00 PM

36	Julie Adams	7/5/2019 11:56 AM
37	Zachary Faddis	7/5/2019 11:08 AM
38	Robby Taylor	7/5/2019 10:46 AM
39	Greg Kiloh	7/5/2019 10:46 AM
40	Graham Carter	7/5/2019 10:31 AM
41	Jon Johnson	7/5/2019 10:02 AM
42	Cody Smith	7/5/2019 9:11 AM
43	Laura Minnigerode	7/5/2019 8:45 AM
14	Ryan Johnson	7/5/2019 7:45 AM
45	Albert Diaz	7/4/2019 10:37 PM
46	Susan Somers	7/4/2019 9:48 PM
17	Jose Moreno	7/4/2019 8:39 PM
18	Rudy Colmenero	7/4/2019 8:22 PM
19	Jonathan Kennedy	7/4/2019 7:04 PM
50	Bill Stout	7/4/2019 6:35 PM
51	Paul Smith	7/4/2019 6:23 PM
52	Ima Hogg	7/4/2019 5:38 PM
53	Eric Guidry	7/4/2019 5:12 PM
54	Philip Wiley	7/4/2019 12:45 PM
55	James Welcome	7/4/2019 12:02 PM
56	Joshua Mitchell	7/4/2019 11:24 AM
57	Jason wrobel	7/4/2019 11:10 AM
58	Stephen Ratke	7/4/2019 11:03 AM
59	Jason VanFickell	7/4/2019 10:57 AM
60	Anon ymous	7/4/2019 10:46 AM
61	Carol Haywood	7/4/2019 9:38 AM
62	Jessica Rollason	7/4/2019 8:40 AM
63	Eastside Citizen	7/4/2019 8:20 AM
64	Why?	7/4/2019 7:24 AM
35	Liz Warner	7/4/2019 7:01 AM
66	Dustin Kim	7/4/2019 6:45 AM
67	Kevin Lehnhardt	7/4/2019 5:50 AM
68	Walt Tashnick	7/4/2019 1:01 AM
69	Rafael Sanchez	7/3/2019 11:10 PM
70	Taryn Hall	7/3/2019 10:38 PM
71	Josh Graham	7/3/2019 9:05 PM
72	john doe	7/3/2019 8:57 PM
73	TJ Stewart	7/3/2019 8:07 PM
74	Alan Rivaldo	7/3/2019 7:11 PM
75	Kristi Moore	7/3/2019 6:48 PM
76	David Olesch	7/3/2019 6:15 PM

77	Hank Morgan	7/3/2019 5:58 PM
78	John Mistrot	7/3/2019 5:47 PM
79	Andrew Jurkins	7/3/2019 5:26 PM
80	amit anandwala	7/3/2019 5:10 PM
81	Brent Jutras	7/3/2019 4:34 PM
82	Garrett Scott	7/3/2019 4:06 PM
83	David Meeker	7/3/2019 3:52 PM
84	Justin Cooper	7/3/2019 3:50 PM
85	Clay Hunn	7/3/2019 3:50 PM
86	Grant Zimmerman	7/3/2019 3:47 PM
87	Philip sweet	7/3/2019 3:21 PM
88	Taylor wagen	7/3/2019 3:21 PM
89	Brendan Wittstruck	7/3/2019 3:15 PM
90	Ryan Veltidi	7/3/2019 3:11 PM
91	Parker Welch	7/3/2019 3:08 PM
92	Kate Tenenbaum	7/3/2019 3:03 PM
93	Lucas Smith	7/3/2019 3:00 PM
94	Matt Arth	7/3/2019 2:33 PM
95	Annie Thompson	7/2/2019 5:29 PM
96	Stephanie Rodriguez	7/2/2019 3:25 PM
97	Andrei Chaveston	7/1/2019 3:24 PM
98	Michael Nahas	7/1/2019 10:22 AM
99	Lori Renteria	6/26/2019 3:02 PM
100	Katie Stewart	6/26/2019 1:33 PM
101	Meenay Bednar	6/24/2019 6:58 PM
102	Hart Liddell	6/23/2019 5:44 PM
103	Sandra Boone	6/22/2019 2:45 PM
104	Lauren Neugebauer	6/19/2019 7:54 PM
105	Daniel Riegel	6/19/2019 3:13 PM
106	Ann DeSanctis	6/18/2019 12:25 PM
107	David Organ	6/17/2019 9:27 AM
108	Tom Wald	6/16/2019 6:06 PM
109	Kate Friday	6/15/2019 9:52 PM
110	D Castro	6/13/2019 4:25 PM
111	Sara Zamarripa	6/13/2019 3:11 PM
112	Margo Donnelly	6/13/2019 10:39 AM
113	Paul Saldana	6/12/2019 7:41 PM
114	Adrienne	6/12/2019 7:36 PM
	Arthur Boone	6/12/2019 11:41 AM
115	Althur boone	0/12/2019 11.41 AW
115 116	Erik Andersen	6/11/2019 7:42 PM

118	Eric Willis	6/11/2019 12:13 PM
119	Brittanie MacLean	6/11/2019 10:13 AM
120	Marcel	6/11/2019 10:03 AM
121	Dean Dreier	6/10/2019 12:48 PM
122	Mary Kleypas	6/10/2019 11:22 AM
123	Marina Islas	6/10/2019 11:00 AM
124	Mike Garrison	6/10/2019 10:56 AM
125	Prefer no to give	6/10/2019 10:53 AM
126	Emily P	6/10/2019 10:23 AM
127	Marie Acuna	6/9/2019 3:54 PM
128	Phil Ramunno	6/8/2019 6:16 PM
129	Mary Ann Hubbard	6/8/2019 3:28 PM
130	Nicholas Fazzio	6/8/2019 1:52 PM
131	Kelsey G	6/8/2019 1:34 PM
132	Clint Dein	6/8/2019 12:03 PM
133	Ally Dein	6/8/2019 11:34 AM
134	Leslie Olsovsky	6/8/2019 11:20 AM
135	Paul Byars	6/8/2019 11:14 AM
136	Stephen Rayos	6/8/2019 11:10 AM
137	Eduardo Perez	6/8/2019 10:57 AM
138	Farah Rivera	6/8/2019 10:28 AM
139	Kay Humphreys & FIREFLY	6/8/2019 10:21 AM
140	steve nelson	6/8/2019 10:16 AM
141	A neighbor	6/8/2019 9:31 AM
142	Rosalie Ambrosino	6/7/2019 11:00 PM
143	Filip Vracar	6/7/2019 9:51 PM
144	Aaron Choate	6/7/2019 5:58 PM
145	Elena Eidelberg	6/7/2019 5:40 PM
146	Todd Gerlach	6/7/2019 2:29 PM
147	John Dahlheim	6/7/2019 1:48 PM
148	Jake Barrett	6/7/2019 1:09 PM
149	steven goff	6/7/2019 11:23 AM
150	Aaron Dubrow	6/7/2019 10:55 AM
151	Fletcher Funk	6/7/2019 10:47 AM
152	Mindy Cooper	6/7/2019 9:35 AM
153	Gergo Perlaky	6/7/2019 9:34 AM
154	Jon Green	6/7/2019 9:20 AM
155	Dee Godwin	6/7/2019 8:31 AM
156	Kevin Ramberg	6/7/2019 8:08 AM
157	Katie Woodruff	6/7/2019 6:59 AM
158	Kim Ferguson	6/7/2019 6:17 AM

159	Abram Omaits	6/7/2019 5:08 AM
160	Lance Weihmuller	6/6/2019 11:41 PM
161	Andrew	6/6/2019 11:17 PM
162	Rolando Estrada	6/6/2019 11:11 PM
163	Shannon Stewart	6/6/2019 11:03 PM
164	Mark Wilson	6/6/2019 9:59 PM
165	Matt Arth	6/6/2019 9:45 PM
166	Neal Gilbreath	6/6/2019 9:34 PM
167	Sahiti Karempudi	6/6/2019 8:06 PM
168	joey williams	6/5/2019 9:06 PM
169	Kamia Rathore	6/4/2019 3:59 PM
170	Kathryn Flowers	6/3/2019 9:14 PM
171	Cindy Stewart	6/2/2019 12:24 PM
172	Johnny Davila	5/31/2019 11:08 AM
173	Drew Carman	5/31/2019 7:55 AM
174	Bruce Ravenscraft	5/30/2019 9:27 PM
175	Lisa H	5/30/2019 8:25 PM
176	Allison White	5/30/2019 5:10 PM
177	david porter	5/30/2019 4:30 PM
178	Hillary Lee	5/30/2019 4:18 PM
179	Jacob Hendrickson	5/30/2019 4:11 PM
180	Parker Welch	5/30/2019 12:18 PM
181	margaret hanks	5/30/2019 9:06 AM
182	Bart Padar	5/30/2019 6:48 AM
183	XX	5/29/2019 9:52 PM
184	Karl Loftis	5/29/2019 4:29 PM
185	Phil Thomas	5/29/2019 4:24 PM
186	Carol Stall	5/29/2019 4:20 PM
187	Suzie Baker	5/29/2019 4:16 PM
188	Tracy Goodman	5/29/2019 4:11 PM
189	Bryce Goodman	5/29/2019 4:08 PM
190	Carla Epperson	5/29/2019 4:04 PM
191	abby reyes	5/29/2019 4:03 PM
192	Nick Koontz	5/29/2019 4:02 PM
193	Theron Sweet	5/29/2019 4:00 PM
194	Mary Zambrano	5/29/2019 3:47 PM
195	Lino Mendiola	5/27/2019 9:49 PM
196	Alexandra Castaneda	5/26/2019 3:50 AM
197	Rene Albee	5/25/2019 3:53 PM
198	Jody Zemel	5/24/2019 10:49 AM

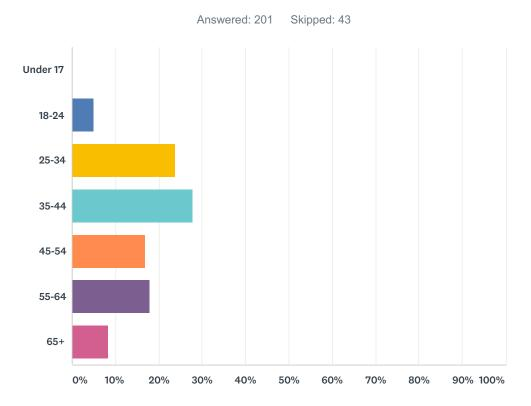
200	Richard Kranz	5/23/2019 8:22 AM
201	Edie Cassell	5/22/2019 9:56 PM
202	Mary Ybarra	5/22/2019 6:04 PM
203	Patrick Jones	5/22/2019 4:43 PM
204	Mike Schofield	5/22/2019 3:27 PM
205	Michael Brady	5/22/2019 3:18 PM
206	Carol	5/22/2019 2:56 PM
207	Alyshia Ledlie	5/22/2019 9:48 AM
208	Emily	5/22/2019 9:23 AM

Q15 At what email address would you like to be contacted?

Answered: 151 Skipped: 93

Emails redacted from published results to protect personally identifiable information.	

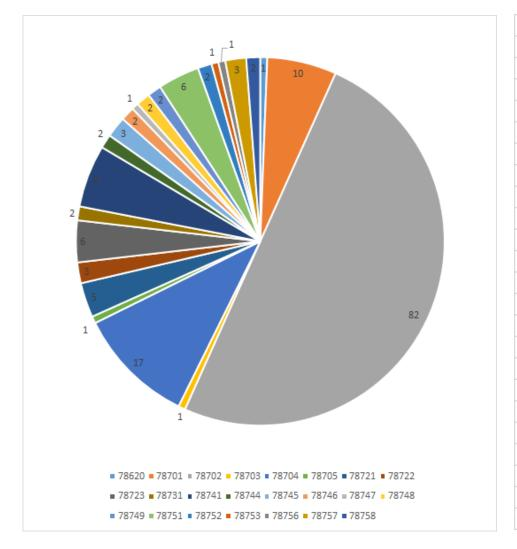
Q16 Age Group (Optional)



ANSWER CHOICES	RESPONSES	
Under 17	0.00%	0
18-24	4.98%	10
25-34	23.88%	48
35-44	27.86%	56
45-54	16.92%	34
55-64	17.91%	36
65+	8.46%	17
TOTAL		201

Q17 Home Zip Code (Optional)

Answered: 164 Skiped: 80



78620	1
78701	10
78702	82
78703	1
78704	17
78705	1
78721	5
78722	3
78723	6
78731	2
78741	9
78744	2
78745	3
78746	2
78747	1
78748	2
78749	2
78751	6
78752	2
78753	1
78756	1
78757	3
78758	2
Grand Cou	164

Q17 Home Zip Code (Optional)

Answered: 164 Skipped: 80

1 78745 7892019 11:06 AM 2 78741 7892019 11:06 AM 3 78704 7892019 8:36 AM 4 78704 7892019 11:54 PM 5 78702 7892019 11:54 PM 6 78752 7862019 11:25 AM 7 78702 7862019 11:26 AM 8 78702 7862019 452 PM 10 78702 7852019 452 PM 11 78702 7852019 2:12 PM 12 78702 7852019 2:12 PM 13 78702 7852019 2:10 PM 14 78702 7852019 2:10 PM 15 78702 7852019 2:00 PM 14 78702 7852019 2:00 PM 15 78702 7852019 1:00 PM 16 78749 7852019 1:00 PM 17 78702 7852019 1:10 PM 18 78702 7852019 1:10 PM 18 78702 7852019 1:10 PM 20 78702 7852019 1:10 PM 21 78702 7852019 1:10 PM 22 78702 7852019 1:10 PM	#	RESPONSES	DATE
3 78704 7/9/2019 8:36 AM 4 78704 7/9/2019 1:17 AM 5 78702 7/8/2019 11:54 PM 6 78752 7/8/2019 11:55 AM 7 78702 7/8/2019 11:28 AM 8 78702 7/8/2019 9:14 AM 9 78702 7/5/2019 4:52 PM 10 78702 7/5/2019 2:15 PM 11 78702 7/5/2019 2:15 PM 12 78702 7/5/2019 2:15 PM 12 78702 7/5/2019 2:10 PM 12 78702 7/5/2019 2:00 PM 14 78702 7/5/2019 2:00 PM 15 78702 7/5/2019 1:00 PM 16 78749 7/5/2019 1:00 PM 18 78749 7/5/2019 1:00 PM 18 78749 7/5/2019 1:40 PM 18 78749 7/5/2019 1:47 PM 19 78702 7/5/2019 1:47 PM 20 78702 7/5/2019 1:49 PM 21 78702 7/5/2019 1:00 PM 22	1	78745	7/9/2019 1:16 PM
4 78704 7892019 1:17 AM 5 78702 7882019 11:54 PM 6 78752 782019 11:35 AM 7 78702 782019 11:35 AM 8 78702 782019 9:14 AM 9 78702 752019 9:15 PM 10 78702 752019 2:15 PM 11 78702 752019 2:12 PM 12 78721 752019 2:10 PM 13 78702 752019 2:10 PM 14 78702 752019 2:10 PM 15 78702 752019 2:10 PM 16 78702 752019 2:10 PM 16 78702 752019 1:50 PM 16 78702 752019 1:50 PM 17 78749 752019 1:52 PM 18 78749 752019 1:42 PM 18 78702 752019 1:42 PM 20 78702 752019	2	78741	7/9/2019 11:06 AM
5 78702 7/8/2019 11:54 PM 6 78752 7/8/2019 11:35 AM 7 78702 7/8/2019 11:28 AM 8 78702 7/8/2019 9:14 AM 9 78702 7/5/2019 4:52 PM 10 78702 7/5/2019 2:15 PM 11 78702 7/5/2019 2:10 PM 12 78721 7/5/2019 2:10 PM 13 78702 7/5/2019 2:00 PM 14 78702 7/5/2019 2:00 PM 15 78702 7/5/2019 1:56 PM 16 78702 7/5/2019 1:56 PM 17 78741 7/5/2019 1:56 PM 18 78752 7/5/2019 1:56 PM 19 78702 7/5/2019 1:56 PM 20 78702 7/5/2019 1:50 PM 21 78702 7/5/2019 1:50 PM 22	3	78704	7/9/2019 8:36 AM
6 78752 78702 78/2019 11.28 AM 7 78702 78/2019 11.28 AM 8 78702 76/2019 9.14 AM 9 78702 75/2019 452 PM 10 78702 75/2019 215 PM 11 78702 75/2019 216 PM 12 78721 75/2019 206 PM 13 78702 75/2019 201 PM 14 78702 75/2019 1.68 PM 15 78702 75/2019 1.58 PM 16 78702 75/2019 1.59 PM 16 78741 75/2019 1.49 PM 18 78742 75/2019 1.49 PM 19 78702 75/2019 1.49 PM 20 78702 75/2019 1.49 PM 21 78702 75/2019 1.59 PM 22 78702 75/2019 1.59 PM 23 78702 75/2019 1.59 PM 24 78702 75/2019 1.59 PM 25 78702 75/2019 1.59 PM 26 78702 75/2019 1.50 PM 27 78702 75/2019 1.50 PM 28 78702 75/2	4	78704	7/9/2019 1:17 AM
7 78702 7/8/2019 9:14 AM 8 78702 7/8/2019 9:14 AM 9 78702 7/5/2019 4:52 PM 10 78702 7/5/2019 2:15 PM 11 78702 7/5/2019 2:10 PM 12 78721 7/5/2019 2:00 PM 14 78702 7/5/2019 2:00 PM 14 78702 7/5/2019 1:00 PM 15 78702 7/5/2019 1:05 PM 16 78749 7/5/2019 1:05 PM 17 78741 7/5/2019 1:49 PM 18 78742 7/5/2019 1:49 PM 19 78702 7/5/2019 1:49 PM 20 78702 7/5/2019 1:49 PM 21 78702 7/5/2019 1:39 PM 22 78702 7/5/2019 1:39 PM 23 78702 7/5/2019 1:39 PM 24 78702 7/5/2019 1:05 PM 25 78702 7/5/2019 1:05 PM 26 78702 7/5/2019 1:05 PM 27 78702 7/5/2019 1:05 PM 28 78702 7/5/2019 1:05 PM 29 78702 <td< td=""><td>5</td><td>78702</td><td>7/8/2019 11:54 PM</td></td<>	5	78702	7/8/2019 11:54 PM
8 78702 7/6/2019 9:14 AM 9 78702 7/5/2019 4:52 PM 10 78702 7/5/2019 2:15 PM 11 78702 7/5/2019 2:12 PM 12 78721 7/5/2019 2:00 PM 13 78702 7/5/2019 2:01 PM 14 78702 7/5/2019 1:56 PM 15 78702 7/5/2019 1:59 PM 16 78749 7/5/2019 1:59 PM 18 78741 7/5/2019 1:49 PM 19 78702 7/5/2019 1:49 PM 19 78702 7/5/2019 1:49 PM 20 78702 7/5/2019 1:49 PM 21 78702 7/5/2019 1:37 PM 22 78702 7/5/2019 1:39 PM 23 78702 7/5/2019 1:39 PM 24 78702 7/5/2019 1:29 PM 25 78702 7/5/2019 1:29 PM 26 78702 7/5/2019 1:29 PM 27 78702 7/5/2019 1:29 PM 28 78702 7/5/2019 1:29 PM 30 78702 7/5/2019 1:29 PM 31 78702 <t< td=""><td>6</td><td>78752</td><td>7/8/2019 11:35 AM</td></t<>	6	78752	7/8/2019 11:35 AM
9 78702 7/5/2019 4:52 PM 10 78702 7/5/2019 2:15 PM 11 78702 7/5/2019 2:12 PM 12 78721 7/5/2019 2:10 PM 13 78702 7/5/2019 2:06 PM 14 78702 7/5/2019 2:07 PM 15 78702 7/5/2019 1:55 PM 16 78749 7/5/2019 1:52 PM 17 78741 7/5/2019 1:49 PM 18 78745 7/5/2019 1:49 PM 19 78702 7/5/2019 1:42 PM 20 78702 7/5/2019 1:42 PM 21 78702 7/5/2019 1:42 PM 22 78702 7/5/2019 1:37 PM 23 78702 7/5/2019 1:13 PM 24 78702 7/5/2019 1:13 PM 25 78702 7/5/2019 1:05 PM 26 78702 7/5/2019 1:05 PM 27 78702 7/5/2019 1:05 PM 28 78702 7/5/2019 1:24 PM 29 78702 7/5/2019 1:24 PM 30 78702 7/5/2019 1:24 PM 30 78702 <	7	78702	7/8/2019 11:28 AM
10 78702 7/5/2019 2:15 PM 11 78702 7/5/2019 2:12 PM 12 78721 7/5/2019 2:10 PM 13 78702 7/5/2019 2:06 PM 14 78702 7/5/2019 2:01 PM 15 78702 7/5/2019 1:56 PM 16 78749 7/5/2019 1:52 PM 17 78741 7/5/2019 1:49 PM 18 78702 7/5/2019 1:47 PM 19 78702 7/5/2019 1:42 PM 20 78702 7/5/2019 1:47 PM 21 78702 7/5/2019 1:37 PM 22 78702 7/5/2019 1:37 PM 23 78702 7/5/2019 1:13 PM 24 78702 7/5/2019 1:02 PM 25 78702 7/5/2019 1:02 PM 26 78702 7/5/2019 1:02 PM 27 78702 7/5/2019 1:25 PM 28 78702 7/5/2019 1:25 PM 29 78702 7/5/2019 1:25 PM 29 78702 7/5/2019 1:25 PM 30 78702 7/5/2019 1:25 PM 31 78702	8	78702	7/6/2019 9:14 AM
11 78702 7/5/2019 2:12 PM 12 78721 7/5/2019 2:00 PM 13 78702 7/5/2019 2:01 PM 14 78702 7/5/2019 2:01 PM 15 78702 7/5/2019 1:56 PM 16 78749 7/5/2019 1:52 PM 17 78741 7/5/2019 1:49 PM 18 78702 7/5/2019 1:47 PM 19 78702 7/5/2019 1:42 PM 20 78702 7/5/2019 1:49 PM 21 78702 7/5/2019 1:37 PM 22 78702 7/5/2019 1:39 PM 23 78702 7/5/2019 1:05 PM 24 78702 7/5/2019 1:05 PM 25 78702 7/5/2019 1:05 PM 26 78702 7/5/2019 1:25 PM 27 78702 7/5/2019 1:25 PM 28 78702 7/5/2019 1:25 PM 29 78702 7/5/2019 1:25 PM 29 78702 7/5/2019 1:25 PM 29 78702 7/5/2019 1:25 PM 30 78702 7/5/2019 1:25 PM 30 78702	9	78702	7/5/2019 4:52 PM
12 78721 7/5/2019 2:10 PM 13 78702 7/5/2019 2:06 PM 14 78702 7/5/2019 2:01 PM 15 78702 7/5/2019 1:56 PM 16 78749 7/5/2019 1:52 PM 17 78741 7/5/2019 1:49 PM 18 78745 7/5/2019 1:47 PM 19 78702 7/5/2019 1:42 PM 20 78702 7/5/2019 1:40 PM 21 78702 7/5/2019 1:37 PM 22 78702 7/5/2019 1:37 PM 23 78702 7/5/2019 1:19 PM 24 78702 7/5/2019 1:19 PM 25 78702 7/5/2019 1:05 PM 26 78702 7/5/2019 1:05 PM 27 78702 7/5/2019 1:254 PM 28 78702 7/5/2019 12:59 PM 29 78702 7/5/2019 12:54 PM 29 78702 7/5/2019 12:54 PM 30 78702 7/5/2019 12:54 PM 30 78702 7/5/2019 12:54 PM 31 78702 7/5/2019 12:54 PM 32 78704	10	78702	7/5/2019 2:15 PM
13 78702 7/5/2019 2:06 PM 14 78702 7/5/2019 2:01 PM 15 78702 7/5/2019 1:56 PM 16 78749 7/5/2019 1:52 PM 17 78741 7/5/2019 1:49 PM 18 78745 7/5/2019 1:47 PM 19 78702 7/5/2019 1:42 PM 20 78702 7/5/2019 1:40 PM 21 78702 7/5/2019 1:37 PM 22 78702 7/5/2019 1:19 PM 23 78702 7/5/2019 1:13 PM 24 78702 7/5/2019 1:19 PM 25 78702 7/5/2019 1:05 PM 26 78702 7/5/2019 1:05 PM 27 78702 7/5/2019 1:259 PM 28 78702 7/5/2019 1:254 PM 29 78702 7/5/2019 1:250 PM 30 78702 7/5/2019 1:250 PM 30 78702 7/5/2019 1:250 PM 30 78702 7/5/2019 1:250 PM 31 78702 7/5/2019 1:250 PM 32 78704 7/5/2019 1:250 PM 33 78704 <td>11</td> <td>78702</td> <td>7/5/2019 2:12 PM</td>	11	78702	7/5/2019 2:12 PM
14 78702 7/5/2019 1:50 PM 15 78702 7/5/2019 1:56 PM 16 78749 7/5/2019 1:52 PM 17 78741 7/5/2019 1:49 PM 18 78745 7/5/2019 1:47 PM 19 78702 7/5/2019 1:42 PM 20 78702 7/5/2019 1:40 PM 21 78702 7/5/2019 1:37 PM 22 78702 7/5/2019 1:19 PM 23 78702 7/5/2019 1:19 PM 24 78702 7/5/2019 1:05 PM 25 78702 7/5/2019 1:05 PM 26 78702 7/5/2019 1:259 PM 27 78702 7/5/2019 1:259 PM 28 78702 7/5/2019 12:44 PM 29 78702 7/5/2019 12:44 PM 29 78702 7/5/2019 12:40 PM 30 78702 7/5/2019 12:50 PM 30 78702 7/5/2019 12:50 PM 31 78702 7/5/2019 12:50 PM 32 78704 7/5/2019 13:50 PM 33 78704 7/5/2019 3:45 AM 34 78702 <td>12</td> <td>78721</td> <td>7/5/2019 2:10 PM</td>	12	78721	7/5/2019 2:10 PM
15 78702 7/5/2019 1:56 PM 16 78749 7/5/2019 1:52 PM 17 78741 7/5/2019 1:49 PM 18 78745 7/5/2019 1:47 PM 19 78702 7/5/2019 1:42 PM 20 78702 7/5/2019 1:49 PM 21 78702 7/5/2019 1:37 PM 22 78702 7/5/2019 1:19 PM 23 78702 7/5/2019 1:05 PM 24 78702 7/5/2019 1:05 PM 25 78702 7/5/2019 1:02 PM 26 78702 7/5/2019 1:254 PM 27 78702 7/5/2019 1:254 PM 28 78702 7/5/2019 1:254 PM 29 78702 7/5/2019 1:254 PM 30 78702 7/5/2019 1:250 PM 30 78702 7/5/2019 1:250 PM 30 78702 7/5/2019 1:250 PM 31 78702 7/5/2019 1:256 AM 31 78702 7/5/2019 1:256 AM 31 78702 7/5/2019 1:256 AM 32 78704 7/5/2019 1:256 AM 33 78707<	13	78702	7/5/2019 2:06 PM
16 78749 75/2019 1:52 PM 17 78741 7/5/2019 1:49 PM 18 78745 7/5/2019 1:47 PM 19 78702 7/5/2019 1:42 PM 20 78702 7/5/2019 1:40 PM 21 78702 7/5/2019 1:37 PM 22 78702 7/5/2019 1:39 PM 23 78702 7/5/2019 1:35 PM 24 78702 7/5/2019 1:05 PM 25 78702 7/5/2019 1:02 PM 26 78702 7/5/2019 12:54 PM 27 78702 7/5/2019 12:54 PM 28 78702 7/5/2019 12:00 PM 29 78702 7/5/2019 12:00 PM 30 78702 7/5/2019 11:06 AM 31 78702 7/5/2019 11:08 AM 31 78702 7/5/2019 11:08 AM 32 78704 7/5/2019 11:08 AM 33 78707 7/5/2019 7:45 AM 34 78701 7/5/2019 7:45 AM 35 78702 7/5/2019 7:45 AM	14	78702	7/5/2019 2:01 PM
17 78741 7/5/2019 1:49 PM 18 78745 7/5/2019 1:47 PM 19 78702 7/5/2019 1:42 PM 20 78702 7/5/2019 1:40 PM 21 78702 7/5/2019 1:37 PM 22 78702 7/5/2019 1:19 PM 23 78702 7/5/2019 1:05 PM 24 78702 7/5/2019 1:05 PM 25 78702 7/5/2019 1:02 PM 26 78702 7/5/2019 1:25 PM 27 78702 7/5/2019 1:254 PM 28 78702 7/5/2019 1:254 PM 29 78702 7/5/2019 1:254 PM 30 78702 7/5/2019 1:20 PM 30 78702 7/5/2019 1:20 PM 31 78702 7/5/2019 1:08 AM 31 78702 7/5/2019 1:08 AM 32 78704 7/5/2019 7:45 AM 33 78757 7/5/2019 7:45 AM 34 78701 7/4/2019 1:037 PM	15	78702	7/5/2019 1:56 PM
18 78745 7/5/2019 1:47 PM 19 78702 7/5/2019 1:42 PM 20 78702 7/5/2019 1:40 PM 21 78702 7/5/2019 1:37 PM 22 78702 7/5/2019 1:19 PM 23 78702 7/5/2019 1:13 PM 24 78702 7/5/2019 1:05 PM 25 78702 7/5/2019 12:59 PM 26 78702 7/5/2019 12:59 PM 27 78702 7/5/2019 12:54 PM 28 78702 7/5/2019 12:44 PM 29 78702 7/5/2019 12:44 PM 29 78702 7/5/2019 11:56 AM 30 78702 7/5/2019 11:56 AM 31 78702 7/5/2019 11:08 AM 32 78704 7/5/2019 1:45 AM 33 78757 7/5/2019 7:45 AM 34 78701 7/4/2019 10:37 PM	16	78749	7/5/2019 1:52 PM
19 78702 7/5/2019 1:42 PM 20 78702 7/5/2019 1:40 PM 21 78702 7/5/2019 1:37 PM 22 78702 7/5/2019 1:19 PM 23 78702 7/5/2019 1:13 PM 24 78702 7/5/2019 1:05 PM 25 78702 7/5/2019 1:02 PM 26 78702 7/5/2019 12:59 PM 27 78702 7/5/2019 12:54 PM 28 78702 7/5/2019 12:00 PM 29 78702 7/5/2019 11:56 AM 30 78702 7/5/2019 11:08 AM 31 78702 7/5/2019 8:45 AM 32 78704 7/5/2019 8:45 AM 33 78757 7/5/2019 7:45 AM 34 78701 7/4/2019 10:37 PM 34 78701 7/4/2019 10:37 PM	17	78741	7/5/2019 1:49 PM
20 78702 7/5/2019 1:40 PM 21 78702 7/5/2019 1:37 PM 22 78702 7/5/2019 1:19 PM 23 78702 7/5/2019 1:05 PM 24 78702 7/5/2019 1:05 PM 25 78702 7/5/2019 12:59 PM 26 78702 7/5/2019 12:54 PM 27 78702 7/5/2019 12:44 PM 28 78702 7/5/2019 12:00 PM 30 78702 7/5/2019 11:06 AM 31 78702 7/5/2019 11:08 AM 31 78702 7/5/2019 11:08 AM 32 78704 7/5/2019 7:45 AM 33 78757 7/5/2019 7:45 AM 34 78701 7/5/2019 7:45 AM	18	78745	7/5/2019 1:47 PM
21 78702 7/5/2019 1:37 PM 22 78702 7/5/2019 1:19 PM 23 78702 7/5/2019 1:33 PM 24 78702 7/5/2019 1:05 PM 25 78702 7/5/2019 1:02 PM 26 78702 7/5/2019 12:59 PM 27 78702 7/5/2019 12:54 PM 28 78702 7/5/2019 12:44 PM 29 78702 7/5/2019 12:00 PM 30 78702 7/5/2019 11:08 AM 31 78702 7/5/2019 11:08 AM 32 78704 7/5/2019 11:08 AM 32 78704 7/5/2019 7:45 AM 33 78757 7/5/2019 7:45 AM 34 78701 7/4/2019 10:37 PM	19	78702	7/5/2019 1:42 PM
22 78702 7/5/2019 1:19 PM 23 78702 7/5/2019 1:05 PM 24 78702 7/5/2019 1:05 PM 25 78702 7/5/2019 1:25 PM 26 78702 7/5/2019 12:59 PM 27 78702 7/5/2019 12:54 PM 28 78702 7/5/2019 12:00 PM 29 78702 7/5/2019 12:00 PM 30 78702 7/5/2019 11:06 AM 31 78702 7/5/2019 11:08 AM 32 78704 7/5/2019 8:45 AM 33 78757 7/5/2019 7:45 AM 34 78701 7/4/2019 10:37 PM	20	78702	7/5/2019 1:40 PM
23 78702 7/5/2019 1:13 PM 24 78702 7/5/2019 1:05 PM 25 78702 7/5/2019 1:259 PM 26 78702 7/5/2019 12:54 PM 27 78702 7/5/2019 12:54 PM 28 78702 7/5/2019 12:44 PM 29 78702 7/5/2019 12:00 PM 30 78702 7/5/2019 11:56 AM 31 78702 7/5/2019 11:08 AM 32 78704 7/5/2019 8:45 AM 33 78757 7/5/2019 7:45 AM 34 78701 7/4/2019 10:37 PM	21	78702	7/5/2019 1:37 PM
24 78702 7/5/2019 1:05 PM 25 78702 7/5/2019 1:59 PM 26 78702 7/5/2019 12:59 PM 27 78702 7/5/2019 12:54 PM 28 78702 7/5/2019 12:44 PM 29 78702 7/5/2019 12:00 PM 30 78702 7/5/2019 11:56 AM 31 78702 7/5/2019 11:08 AM 32 78704 7/5/2019 8:45 AM 33 78757 7/5/2019 7:45 AM 34 78701 7/4/2019 10:37 PM	22	78702	7/5/2019 1:19 PM
25 78702 7/5/2019 1:02 PM 26 78702 7/5/2019 12:59 PM 27 78702 7/5/2019 12:54 PM 28 78702 7/5/2019 12:44 PM 29 78702 7/5/2019 12:00 PM 30 78702 7/5/2019 11:56 AM 31 78702 7/5/2019 11:08 AM 32 78704 7/5/2019 8:45 AM 33 78757 7/5/2019 7:45 AM 34 78701 7/4/2019 10:37 PM	23	78702	7/5/2019 1:13 PM
26 78702 7/5/2019 12:59 PM 27 78702 7/5/2019 12:54 PM 28 78702 7/5/2019 12:44 PM 29 78702 7/5/2019 12:00 PM 30 78702 7/5/2019 11:56 AM 31 78702 7/5/2019 11:08 AM 32 78704 7/5/2019 8:45 AM 33 78757 7/5/2019 7:45 AM 34 78701 7/4/2019 10:37 PM	24	78702	7/5/2019 1:05 PM
27 78702 7/5/2019 12:54 PM 28 78702 7/5/2019 12:44 PM 29 78702 7/5/2019 12:00 PM 30 78702 7/5/2019 11:56 AM 31 78702 7/5/2019 11:08 AM 32 78704 7/5/2019 8:45 AM 33 78757 7/5/2019 7:45 AM 34 78701 7/4/2019 10:37 PM	25	78702	7/5/2019 1:02 PM
28 78702 7/5/2019 12:44 PM 29 78702 7/5/2019 12:00 PM 30 78702 7/5/2019 11:56 AM 31 78702 7/5/2019 11:08 AM 32 78704 7/5/2019 8:45 AM 33 78757 7/5/2019 7:45 AM 34 78701 7/4/2019 10:37 PM	26	78702	7/5/2019 12:59 PM
29 78702 7/5/2019 12:00 PM 30 78702 7/5/2019 11:56 AM 31 78702 7/5/2019 11:08 AM 32 78704 7/5/2019 8:45 AM 33 78757 7/5/2019 7:45 AM 34 78701 7/4/2019 10:37 PM	27	78702	7/5/2019 12:54 PM
30 78702 7/5/2019 11:56 AM 31 78702 7/5/2019 11:08 AM 32 78704 7/5/2019 8:45 AM 33 78757 7/5/2019 7:45 AM 34 78701 7/4/2019 10:37 PM	28	78702	7/5/2019 12:44 PM
31 78702 7/5/2019 11:08 AM 32 78704 7/5/2019 8:45 AM 33 78757 7/5/2019 7:45 AM 34 78701 7/4/2019 10:37 PM	29	78702	7/5/2019 12:00 PM
32 78704 7/5/2019 8:45 AM 33 78757 7/5/2019 7:45 AM 34 78701 7/4/2019 10:37 PM	30	78702	7/5/2019 11:56 AM
33 78757 7/5/2019 7:45 AM 34 78701 7/4/2019 10:37 PM	31	78702	7/5/2019 11:08 AM
34 78701 7/4/2019 10:37 PM	32	78704	7/5/2019 8:45 AM
	33	78757	7/5/2019 7:45 AM
35 78758 7/4/2019 9:48 PM	34	78701	7/4/2019 10:37 PM
	35	78758	7/4/2019 9:48 PM

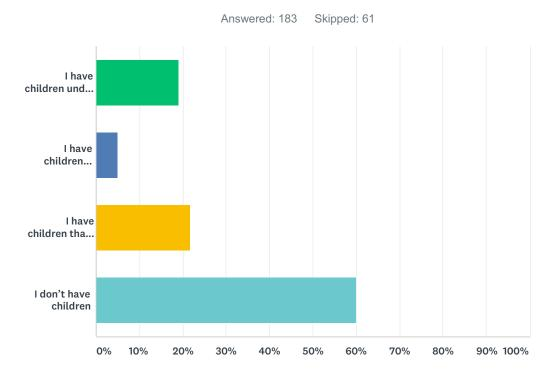
36	78701	7/4/2019 8:22 PM
37	78721	7/4/2019 7:04 PM
38	78723	7/4/2019 6:35 PM
39	78757	7/4/2019 6:23 PM
40	78721	7/4/2019 5:12 PM
41	78701	7/4/2019 12:45 PM
42	78745	7/4/2019 12:02 PM
43	78741	7/4/2019 11:24 AM
44	78702	7/4/2019 11:10 AM
45	78701	7/4/2019 11:03 AM
46	78704	7/4/2019 8:40 AM
47	78702	7/4/2019 8:20 AM
48	78723	7/4/2019 7:24 AM
49	78757	7/4/2019 6:45 AM
50	78703	7/4/2019 1:01 AM
51	78704	7/3/2019 11:10 PM
52	78704	7/3/2019 9:05 PM
53	78702	7/3/2019 8:57 PM
54	78731	7/3/2019 8:07 PM
55	78702	7/3/2019 6:15 PM
56	78751	7/3/2019 5:58 PM
57	78702	7/3/2019 5:47 PM
58	78701	7/3/2019 5:26 PM
59	78702	7/3/2019 5:10 PM
60	78702	7/3/2019 4:34 PM
61	78704	7/3/2019 4:06 PM
62	78702	7/3/2019 3:50 PM
63	78705	7/3/2019 3:47 PM
64	78751	7/3/2019 3:21 PM
65	78702	7/3/2019 3:21 PM
66	78751	7/3/2019 3:15 PM
67	78721	7/3/2019 3:11 PM
68	78702	7/3/2019 3:03 PM
69	78741	7/3/2019 3:00 PM
70	78704	7/3/2019 2:33 PM
71	78701	7/2/2019 5:29 PM
72	78747	7/2/2019 3:25 PM
73	78741	7/1/2019 3:24 PM
74	78751	7/1/2019 10:22 AM
75	78702	6/26/2019 3:02 PM
76	78702	6/24/2019 6:58 PM

77	78702	6/23/2019 5:44 PM
78	78702	6/22/2019 2:45 PM
79	78620	6/19/2019 7:54 PM
80	78701	6/19/2019 3:13 PM
81	78704	6/18/2019 12:25 PM
82	78702	6/17/2019 9:27 AM
83	78722	6/16/2019 6:06 PM
84	78702 / 78752	6/13/2019 4:25 PM
85	78702	6/13/2019 3:11 PM
86	78702	6/13/2019 10:39 AM
87	78744	6/12/2019 7:41 PM
88	78702	6/12/2019 11:41 AM
89	78704	6/11/2019 7:42 PM
90	78704	6/11/2019 1:43 PM
91	78702	6/11/2019 10:13 AM
92	78749	6/10/2019 12:48 PM
93	78702	6/10/2019 11:22 AM
94	78744	6/10/2019 11:00 AM
95	78756	6/10/2019 10:56 AM
96	78702	6/10/2019 10:53 AM
97	78702	6/10/2019 10:23 AM
98	We are grandparents	6/9/2019 3:54 PM
99	78702	6/8/2019 6:16 PM
100	78702	6/8/2019 3:28 PM
101	78702	6/8/2019 1:52 PM
102	78702	6/8/2019 1:34 PM
103	78702	6/8/2019 12:03 PM
104	78702	6/8/2019 11:34 AM
105	78702	6/8/2019 11:20 AM
106	78723	6/8/2019 11:14 AM
107	78753	6/8/2019 11:10 AM
108	78702	6/8/2019 10:57 AM
109	78702	6/8/2019 10:28 AM
110	78702	6/8/2019 10:21 AM
111	78702	6/8/2019 10:16 AM
112	78702	6/8/2019 9:31 AM
113	78701	6/7/2019 11:00 PM
114	78721	6/7/2019 9:51 PM
115	78722	6/7/2019 5:58 PM
116	78741	6/7/2019 5:40 PM
117	78704	6/7/2019 2:29 PM

118	78702	6/7/2019 1:48 PM
119	78748	6/7/2019 11:23 AM
120	78702	6/7/2019 10:55 AM
121	78722	6/7/2019 10:47 AM
122	78741	6/7/2019 9:35 AM
123	78702	6/7/2019 9:34 AM
124	78704	6/7/2019 9:20 AM
125	78741	6/7/2019 8:31 AM
126	78704	6/7/2019 8:08 AM
127	78702	6/7/2019 6:59 AM
128	78751	6/7/2019 6:17 AM
129	78723	6/7/2019 5:08 AM
130	78731	6/6/2019 11:41 PM
131	78702	6/6/2019 11:11 PM
132	78723	6/6/2019 11:03 PM
133	78704	6/6/2019 9:45 PM
134	78702	6/6/2019 9:34 PM
135	78702	6/5/2019 9:06 PM
136	78751	6/4/2019 3:59 PM
137	78723	6/3/2019 9:14 PM
138	78702	6/2/2019 12:24 PM
139	78748	5/31/2019 11:08 AM
140	78746	5/30/2019 9:27 PM
141	78702	5/30/2019 8:25 PM
142	78701	5/30/2019 4:30 PM
143	78746	5/30/2019 4:18 PM
144	78702	5/30/2019 4:11 PM
145	78758	5/29/2019 4:29 PM
146	78702	5/29/2019 4:24 PM
147	78702	5/29/2019 4:20 PM
148	78702	5/29/2019 4:16 PM
149	78702	5/29/2019 4:11 PM
150	78702	5/29/2019 4:08 PM
151	78702	5/29/2019 4:04 PM
152	78741	5/29/2019 4:03 PM
153	78702	5/29/2019 3:47 PM
154	78702	5/26/2019 3:50 AM
155	78704	5/24/2019 10:49 AM
156	78702	5/23/2019 11:49 AM
157	78701	5/23/2019 8:22 AM

159	78702	5/22/2019 4:43 PM
160	78702	5/22/2019 3:27 PM
161	78702	5/22/2019 3:18 PM
162	78704	5/22/2019 2:56 PM
163	78702	5/22/2019 9:48 AM
164	78702	5/22/2019 9:23 AM

Q18 Parenting Status (Optional - check all that apply)



ANSWER CHOICES	RESPONSES	
I have children under the age of 12	19.13%	35
I have children between the ages of 12 and 15	4.92%	9
I have children that are 16 and older	21.86%	40
I don't have children	60.11%	110
Total Respondents: 183		