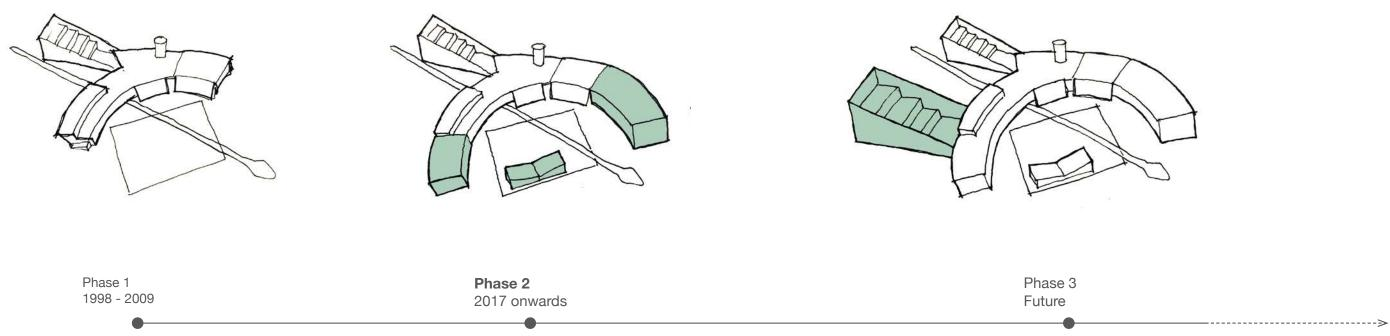
CIP ID#5201.008

ESB-MACC Phase 2 Improvements Schematic Design Presentation Miró Rivera-Tatiana Bilbao LLC

Miró Rivera-Tatiana Bilbao LLC February 9, 2022

MACC DEVELOPMENT

2000: Original Master Plan 2007: Phase 1 = Completed Teodoro González de León 2010: Phase 1A = Completed 2018: Facilities Expansion Plan 2020: Start of Phase 2



THE ESB-MACC Project Development

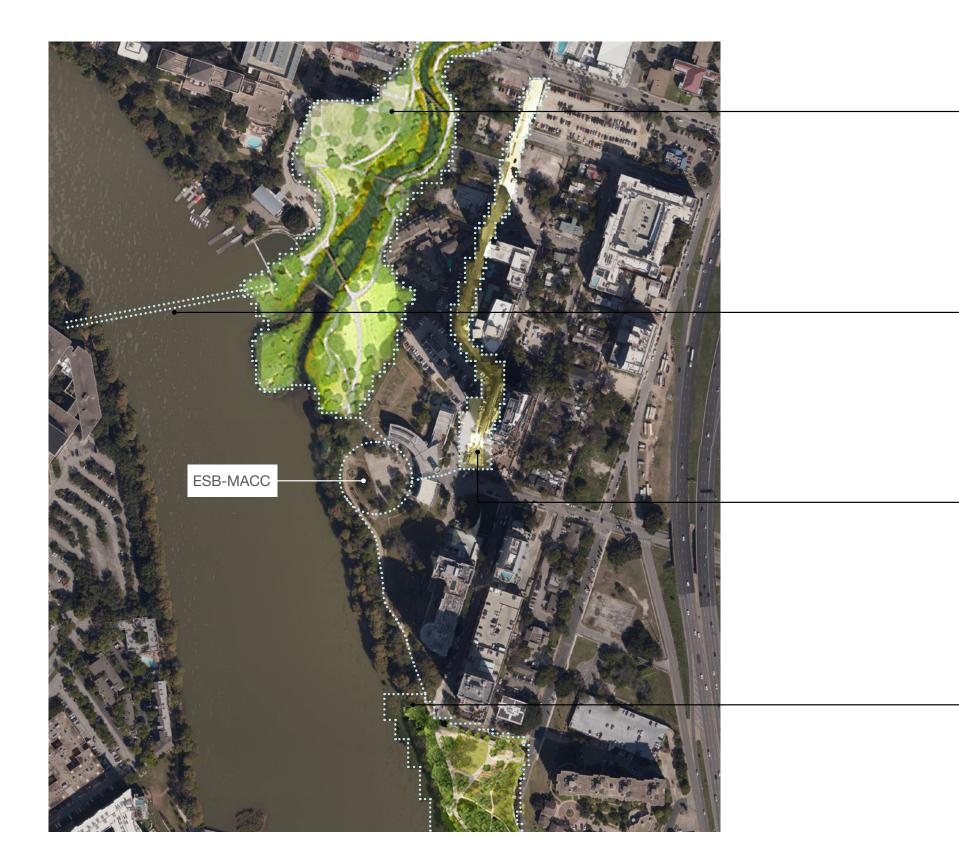
PHASE 2 - MISSION / GOALS

- 1. Increase visibility and presence
- 2. Connect to urban fabric
- 3. Preserve and enhance parkland
- Elevate civic gathering space
 Complete Teodoro's original vision



Urban Design Guidelines Goals

THE ESB-MACC Mission / Goals



Waterloo Greenway Status: In-progress (2021-2026)

Waterloo Greenway is a 1.5-mile park system that encompasses 35 acres of connected green space, beginning at 15th St. and ending at the edge of Lady Bird Lake (alongside the ESB-MACC).

Pontoon Bridge Status: Feasibility

A new pontoon bridge is planned to connect the Waterloo Greenway project with South Austin. The floating bridge will provide pedestrian access across Lady Bird Lake.

Red River St. Extension Status: Feasibility

Red River Street Development is a proposal to improve the Rainey Street area, by connecting Cesar Chavez Street with the ESB-MACC. The proposal includes a new pedestrian, bicycle, and vehicle route to improve mobility in the area, and potentially a new CapMetro bus station close to the ESB-MACC campus.

Rainey Street Trailhead Park Status: Schematic Design

Rainey Street Trailhead Park is a gateway to the riverside trails; an important entry point from Rainey Street that enhances the ecology of the area and provides new recreational uses, increasing amenities for the neighborhood and Trail users.

SITE AND BUILDING ANALYSIS Site, Context and Sustainability





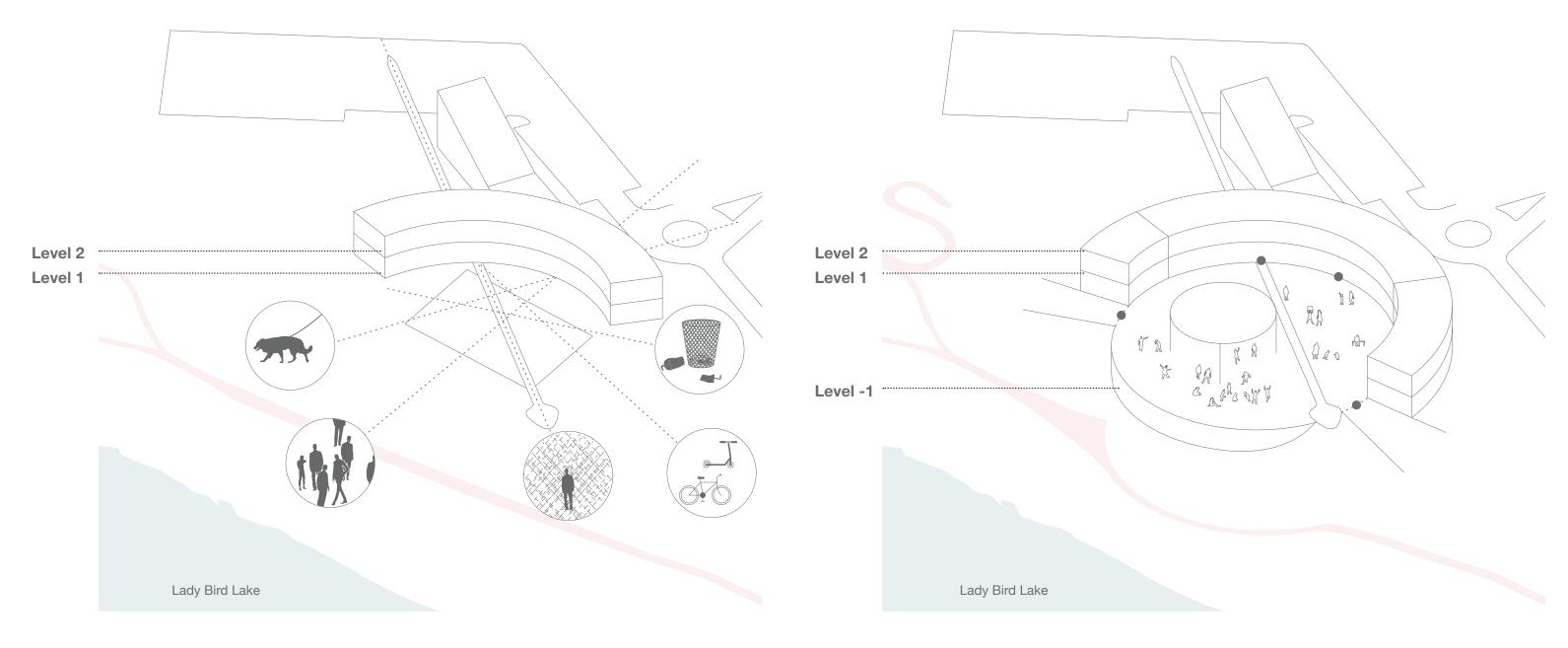






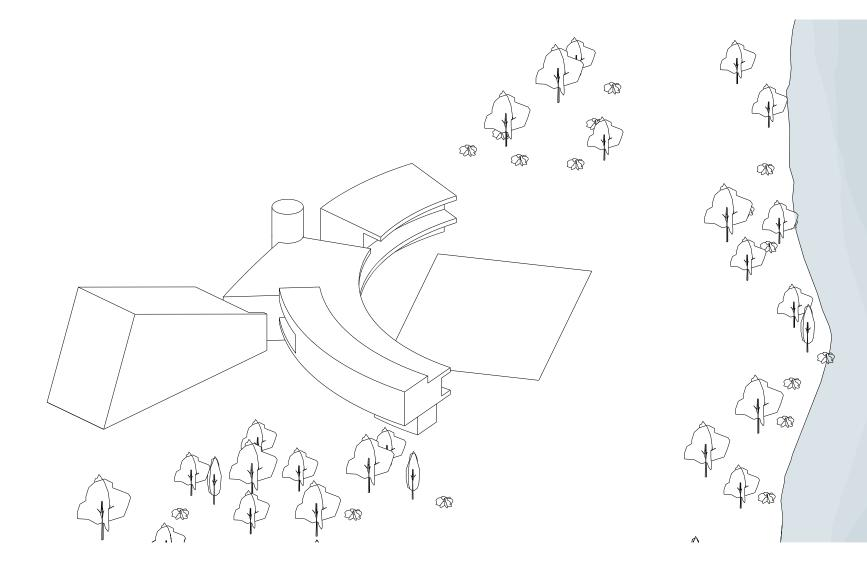


4



Existing condition of the ESB-MACC Plaza

Introduction of a containing wall that limits the Zócalo

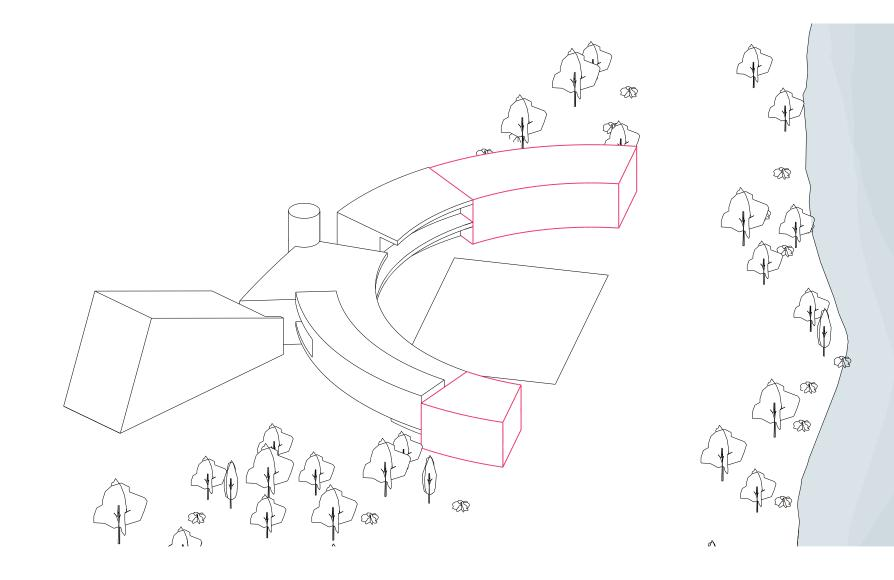


Existing Condition

DESIGN CONCEPT Defining the Space



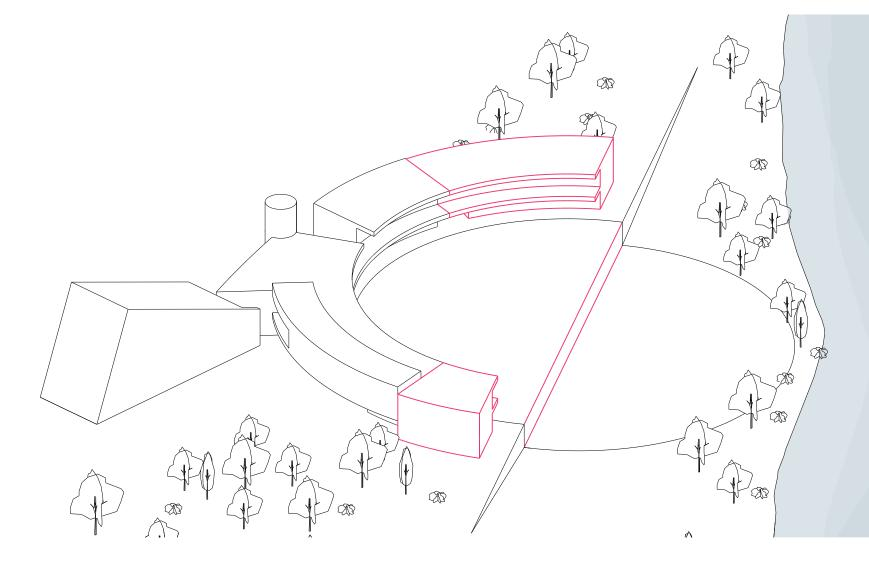
___6



Extension of North and South wings

DESIGN CONCEPT Defining the Space



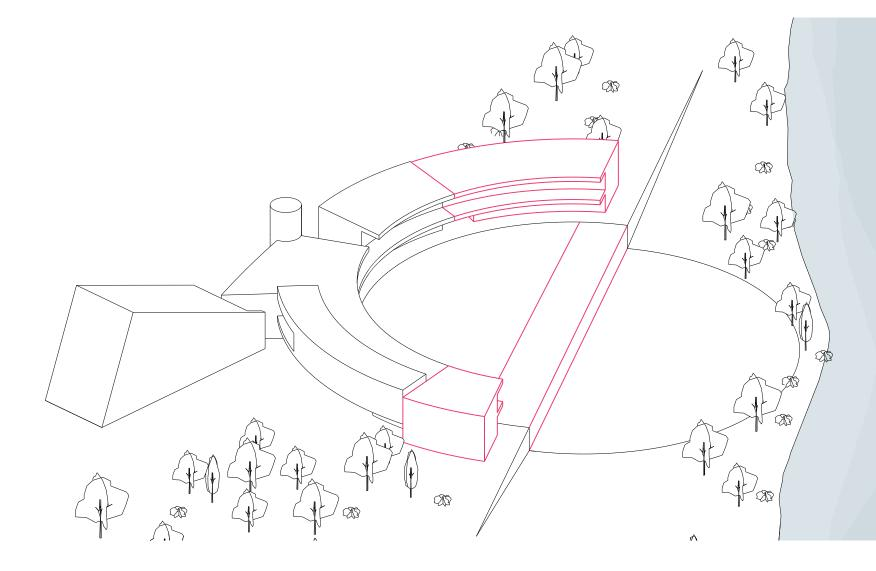


Adding a lake level will provide area to the development while securing the Zócalo

DESIGN CONCEPT Defining the Space



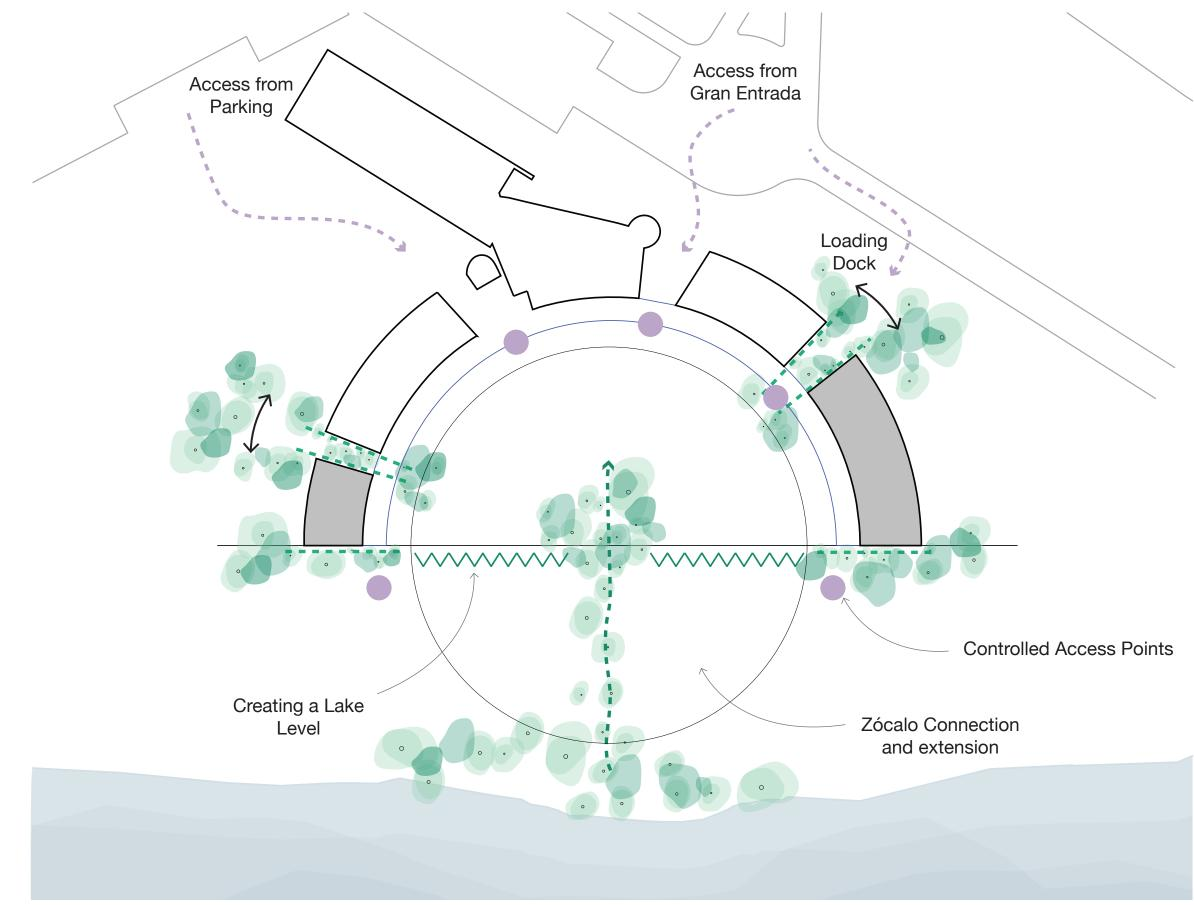
___8



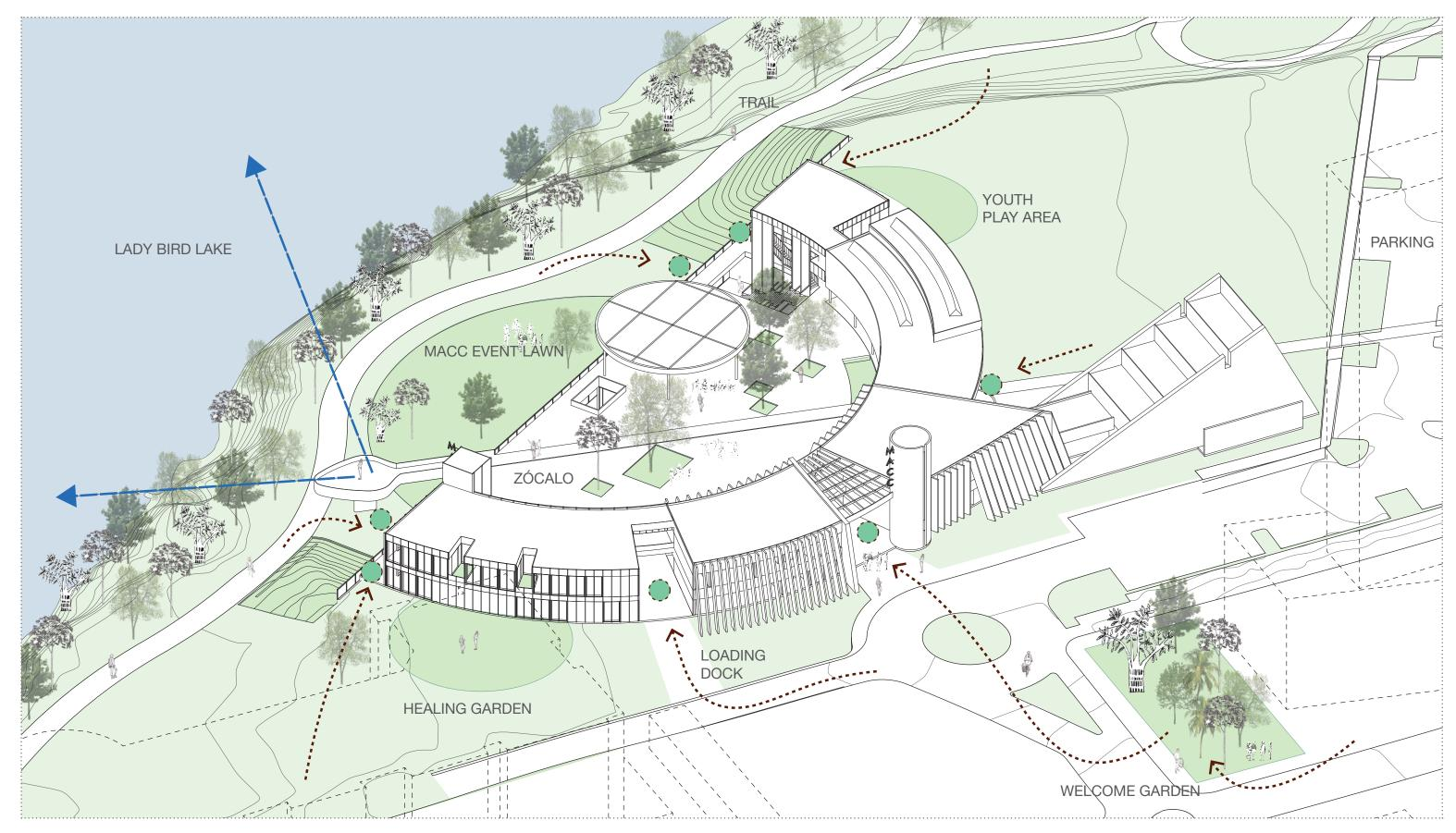
This is where we are today - new wings on the North and South and a Lake Level

DESIGN CONCEPT Defining the Space

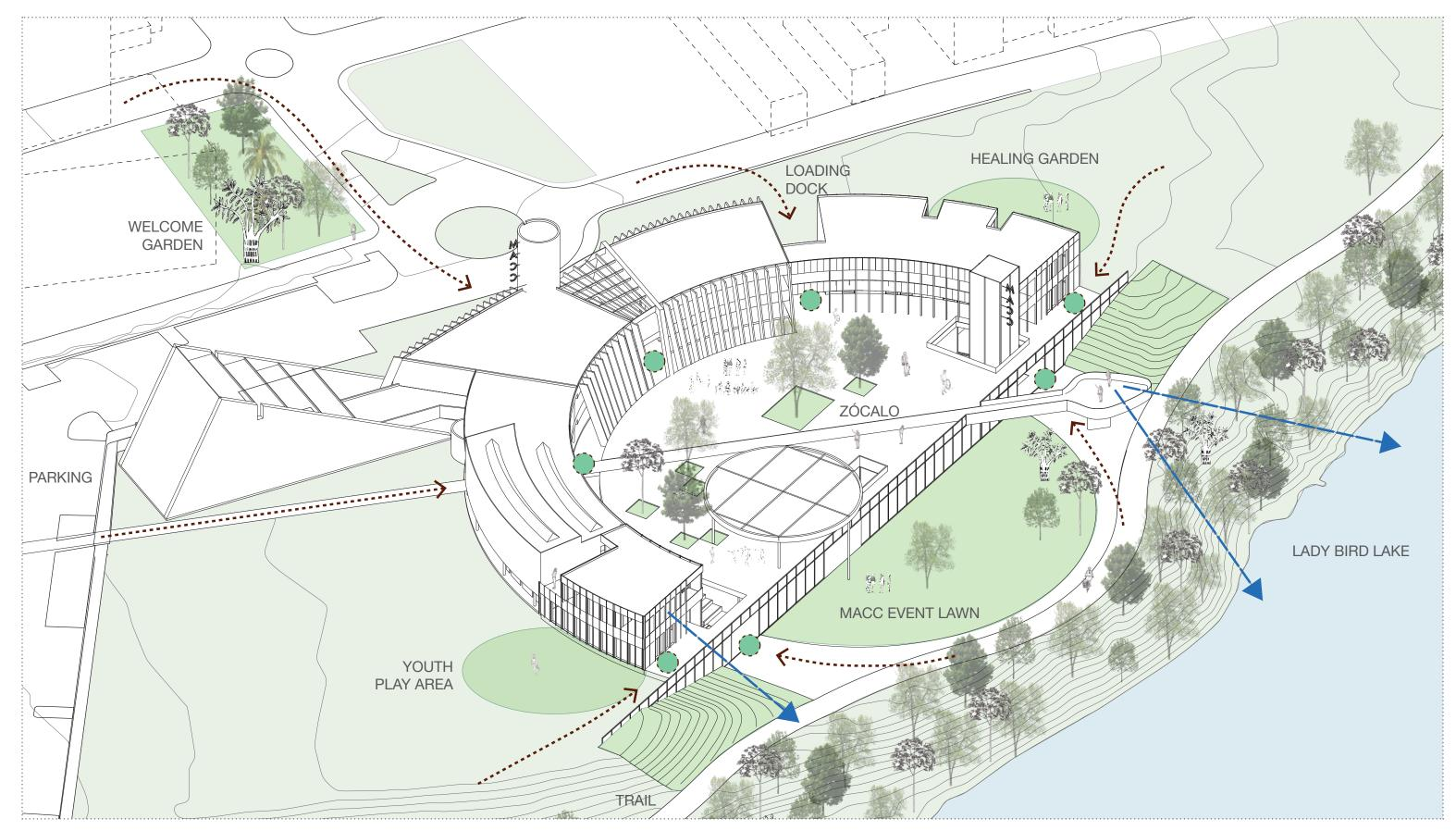




DESIGN CONCEPT Defining the Space



CONCEPT PRINCIPLES Approach, Views, Enclosure & Security, Access, Visibility



CONCEPT PRINCIPLES Approach, Views, Enclosure & Security, Access, Visibility





UNDERSTORY / RIPARIAN

UNDERSTORY / RIPARIAN

SLOPE / RIPARIAN

RAIN GARDEN






CACTUS GARDEN



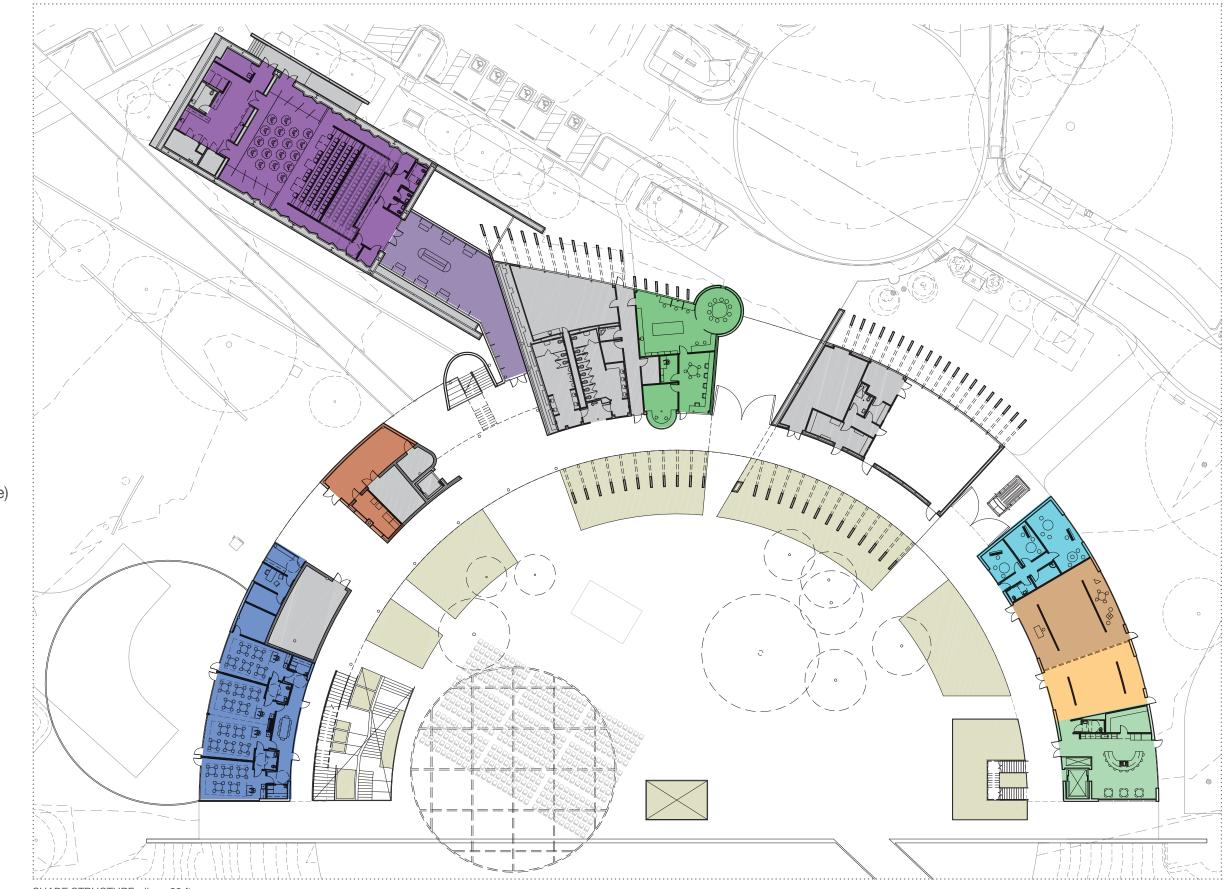


ART LOCATION





WALKTHROUGH Aerial View of Gallery Wing and Lake Level Connection



SHADE STRUCTURE: diam: 80 ft Fits: 450 - 500 seats under the shade structure

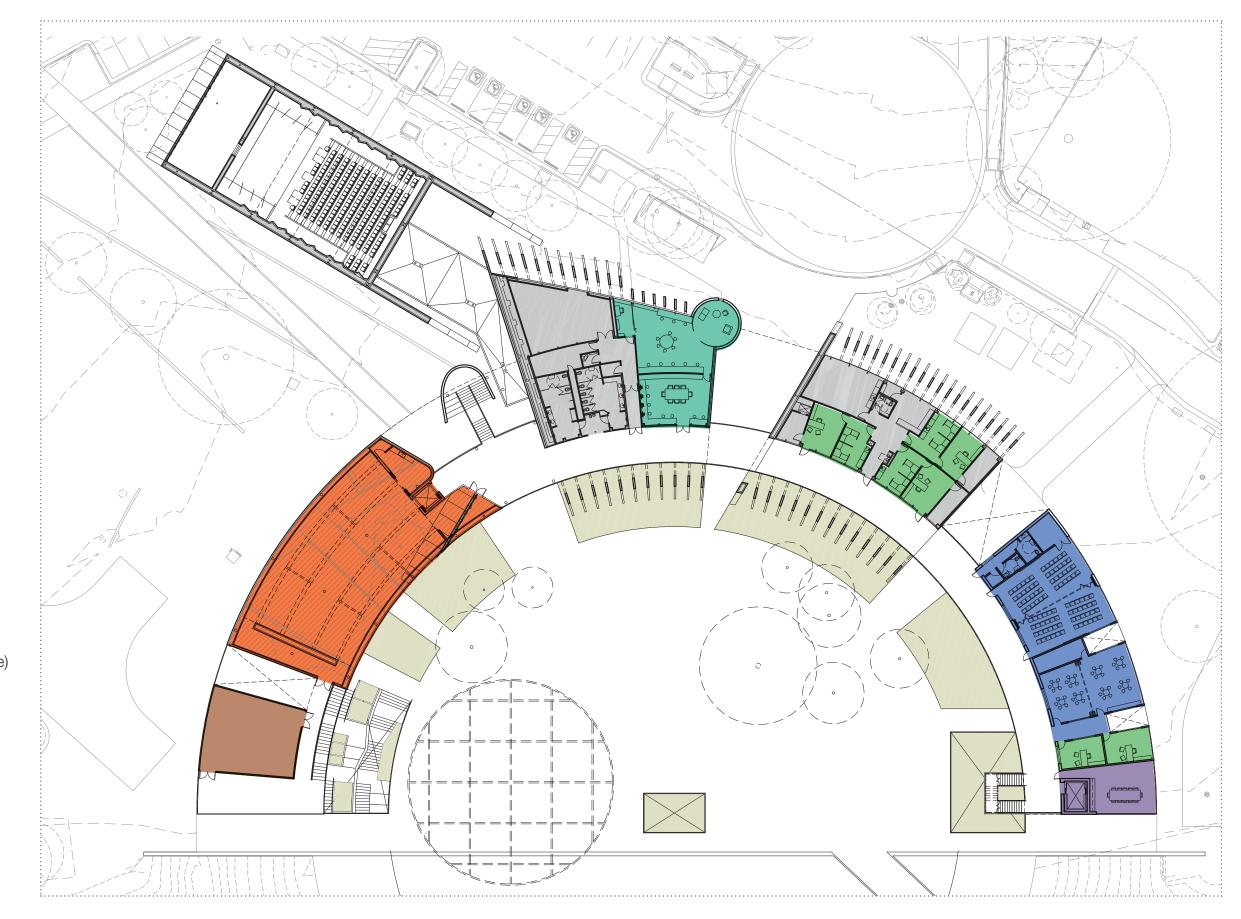
KEY PLAN

Existing (Non-Renovated Space)
Youth Education
Utility / Mechanical
Multi-use Auditorium
Auditorium Lobby
Reception / Visitor Information
Dance Class
Music Room
Community Gallery
Permanent Gallery
Teaching Kitchen

FLOOR PLAN Level 1




WALKTHROUGH Youth Classrooms and Zocalo Staircase



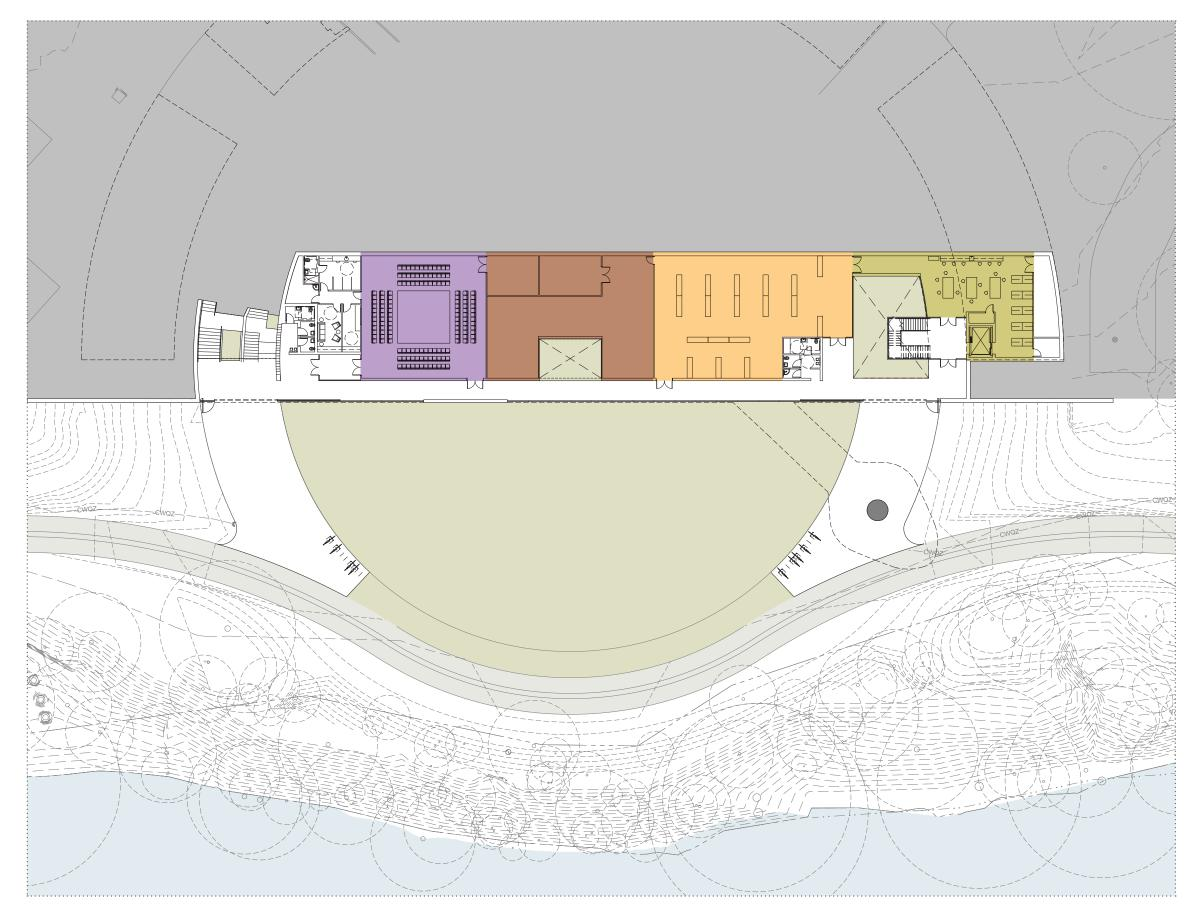




FLOOR PLAN Level 2



WALKTHROUGH Level 2 Circulation







Shell

Permanent Gallery

Prep Room

FLOOR PLAN Lake Level



WALKTHROUGH Zocalo to Lake Level Staircase



WALKTHROUGH Lake Elevation

Tatiana Bilbao Estudio

